Canterbury Water Management Strategy

Strategic Framework - November 2009 Targets updated July 2010.

Canterbury Mayoral Forum



Preface

It is with great pleasure that we are today publishing the Canterbury Water Management Strategy – Framework Document. On behalf of the Canterbury Mayoral Forum we would like to thank Government Ministers, our steering group, our officials and consultants, and all stakeholders and members of the public who have supported us in developing this strategy.

This document is a considerable update on the draft strategy (published in September 2009), and summarises the overall approach and the delivery models we have adopted for the sustainable management and development of the region's water resources in the years ahead.

In the last decade pressure on Canterbury's water resource has increased significantly and with it has emerged a highly adversarial approach to allocation and management, infrastructure provision, and related land management practices which has exacerbated the situation leading to sub-optimal outcomes.

It is not in the best interests of anyone in Canterbury for this situation to continue. The work done in compiling this strategy has demonstrated there is a better way forward, based on collaboration and integrated management that will maximise the opportunities for the environment, economy and community of Canterbury in the years ahead.

Consultation with stakeholders and the general public earlier this year has demonstrated there is a strong support for this initiative. The Ministers of Agriculture and Environment have been closely engaged throughout the development of the strategy and have given their support to the strategy development exercise and its general thrust.

The Canterbury Water Management Strategy will not be implemented overnight. The problems are complex and multi-layered. Ongoing leadership will be required at local, regional and national levels, and the different interest groups will need to cooperate over a sustained period of years to improve management of this vital resource.

In publishing this strategy today, we are committing ourselves to provide the sustained and collaborative leadership that will be needed to turn this strategy into reality.

Bob Parker Chairman

Mayoral Forum

Bede O'Malley Chairman Steering Group

Contents

Executive Summary

Section 1	Role of the strategy	18
	Need for a strategy	
	The status of the strategy	
	 How the strategy has been developed 	
	 Vision - what would success look like? 	
	Principles that must be met	
Section 2	Key challenges	23
	Canterbury's dependence on water	
	Key issues	
	Future trends	
	Implications of further land use intensification	
	 Will the current approach address the problems and de the desired outcomes? 	liver
	 Paradigm shift needed in water management 	
	What are the risks?	
Section 3	Achieving the vision	35
	Options considered	
	 Sustainability assessment 	
	 Outcome of consultation and engagement with stakeho 	lders
	Strategic approach and targets	
Section 4	Coordination and delivery framework	40
	Implementation drivers	
	Integrated water management	
	Water management zones	
	 Implementation programmes 	
	 Governance arrangements 	
	Water Executive	
	 Water infrastructure and services entity 	
	Managing the risks	

	• Overview	
	Ecosystem protection and restoration	
	Investment in new infrastructure	
	Allocation and use of groundwater	
	Water allocation and charging regime	
	Land management practices	
	Water use efficiency	
	Implications for hydro-electricity generators	
	Auditing and enforcement	
Section 6	Legislative implications	56
	Background	
	Maori rights and interests	
	 Empowering water management committees 	
	 Legal status of implementation programmes 	
	Summary of overall approach	
Section 7	Implementation – next steps	59
	Legal powers	
	 Zone and Regional Committees 	
	• Targets	
	Economic assessment	
	 Endorsement by District Councils, Environment Canterbury and Te Runanga o Ngãi Tahu 	
	Implementation programmes	
	Water Executive	
	 Resolution of national issues 	
	 "Immediate Steps" ecosystem protection and restoration programme 	
	 Supply-side arrangements 	
	Implementation timetable	
Section 8	Monitoring implementation of the strategy	65

Section 5 Issues to be covered by the implementation

programmes

49

Annexes

Α.	Mayoral Forum and Steering Group members	
В.	Fundamental Principles	68
C.	Background and current trends	71
D.	Consultation process to date	87
E.	Results of the sustainability appraisal	88
F.	List of submitters and summary of consultation	99
G.	Draft targets in detail	104
Н.	Integrated management framework	127
I.	Biodiversity protection and restoration - Appendix - Summary of "Immediate Steps" restoration actions and planning initiatives	135
J.	Infrastructure options	141
K.	Regulatory backing to the strategy	147
L.	Role, structure and funding of the Water Executive	151

Executive Summary

Role of the strategy

How the strategy has been developed

The Mayoral Forum has provided overall leadership for the project. A multistakeholder Steering Group has supervised the preparation of the strategy.

Need for a strategy

Canterbury's water resources are vitally important to the region and to the nation. Lakes, rivers, streams and aquifers are used for hydro electricity generation, agricultural production and drinking water, as well as for a range of customary and recreational uses.

Water is an essential and integral part of the connection between Ngāi Tahu, as indigenous peoples of the region, and their tribal territory.

In recent years Canterbury's water resources have been coming under pressure. Aquatic health of lowland streams, high country lakes and groundwater has continued to decline, there has been a loss of cultural and recreational opportunities, and the availability of water for use by agriculture is becoming less reliable.

There is now a widely held view among stakeholders and the general public that continuing along the present path for managing water will lead to unacceptable environmental, social, cultural and economic outcomes. The challenges are outlined in the next section.

Key challenges

Pressure on river systems

- Run-of-river takes are near the limit of what can be safely abstracted while maintaining environmental flows.
- Restrictions are already widely in use, with the greatest pressure on lowland streams.

Pressure on aquifer systems

There are now ten red zones in Canterbury, where water has been fully allocated, and four "yellow zones", where allocation exceeds 80% of the allocation limit.

Cumulative effects on ecosystems

- In lowland and coastal areas, remaining indigenous vegetation tends to occur in small, scattered fragments.
- Less than 10% of the region's previously extensive wetlands remain.
- There is a general decline in freshwater biodiversity.
- In parts of the hill and high country, accelerating land use change and intensification is threatening the important indigenous habitat that remains.

Cultural health of waterways

• The cultural health of freshwater in Te Waipounamu is moderate to poor.

Water use efficiency

• Some substantial efficiency gains can be made.

Climate change

- Projections of climate change suggest the region will become drier and need more irrigation simply to maintain existing outputs from the land.
- Natural systems for delivering water will become less reliable and therefore less able to support current levels of output.

Water quality impairment issues

- If there are to be substantial increases in land-uses associated with nitrogen leaching, then there must be a corresponding decrease in nutrient leaching from existing land.
- Modelling suggests it will be possible to substantially increase agricultural output while maintaining groundwater quality within acceptable limits as long as land management practices and technologies that reduce nutrients and other contaminants are applied across the region.
- To achieve this outcome will require existing users of water as well as new users to adopt the improved land management practices and technologies.

Infrastructure issues

- New infrastructure needs to be introduced in conjunction with much more efficient use of water, both by existing users and new users. This will reduce the scale of new infrastructure that has to be built to manageable levels.
- New ways must be found to harness the knowledge and experience of existing irrigators in conjunction with external world class engineering, financial and management resources to build the next generation of storage.

The Vision

What would success look like?

The desired outcome of the strategy is:

To enable present and future generations to gain the greatest social, economic, recreational and cultural benefits from our water resources within an environmentally sustainable framework.

If the strategy is successful, the following features should be evident within 10 years:

- people will feel they are being treated fairly and involved in decisionmaking
- allocation decisions will be resolved in most cases without resorting to the courts
- there will be a high level of audited self management, and compliance action will be targeted on a minority of non-complying water users

- ecosystems, habitats and landscapes will be protected and progressively restored, and indigenous biodiversity will show significant improvement
- water quality will be protected and starting to return to within healthy limits for human health and ecosystems
- opportunities to exercise kaitiakitanga¹ and rangitiratanga² will be operative, and increasing
- opportunities for recreational activities will be returning and improving
- water users will have access to reliable water, which will be used efficiently and productively
- primary production and employment will be increasing, and the net value added by irrigation to the Canterbury economy and the national balance of payments will be increasing
- opportunities for tourism activities based on and around water will be returning and improving, and the net value to Canterbury's economy from these activities will be increasing
- efficiency in the use of energy will be improving
- rural community viability will be improving and community cohesion will be maintained
- understanding and empathy between rural and urban dwellers will be increasing
- the water management system will be better able to adapt to climate change in the future.

Paradigm shift needed in water management

There is a need for new paradigm in the way water is allocated and managed. There **is** capacity for further development but it will require **existing users** and new users to improve the way they use water.

The key changes will be:

• a shift from effects-based management of individual consents to integrated management based on water management zones

- management of the cumulative effects of water abstraction and land use intensification
- water allocation decisions that address sustainable environmental limits and climate variability
- actions to protect and restore freshwater biodiversity, amenity values and natural character.

Regulatory action to deal with environmental problems will need to be complemented with incentive mechanisms that progressively drive efficiency in the use of water and responsible land management practices.

¹ Kaitiakitanga. Traditional guardianship - the active protection and responsibility for natural and physical resources by tangata whenua

² Rangitiratanga - having the mana or authority to exercise the relationship between Māori, and their culture and traditions, with the natural world. Iwi management plans and the active involvement of tāngata whenua in resource management decision-making processes are practical expressions of rangitiratanga

The key incentive mechanism to drive these changes will be the availability of reliable water from new storage and distribution infrastructure. However, this water must not be over-allocated for production purposes, as some water resources have been, but instead used to achieve balanced outcomes. In particular, protection of ecosystems, recreational and customary uses, and environmental conservation can no longer be seen as "add-ons" to development, but mainstream elements of a sustainable agenda.

Achieving the vision

Principles that must be met

Fundamental principles have been developed to underpin the strategy.

First order priorities: environment, customary use, community supplies and stock water.

Second order priorities: irrigation, renewable electricity generation, recreation and amenity

Primary principles – sustainable management, regional approach, and tangata whenua

Supporting principles – natural character, indigenous biodiversity, access, quality drinking water, recreational opportunities, and community and commercial use.

These are designed to ensure that our water resource is managed sustainably.

Targets

The strategy will focus on delivering a balanced set of quantified outcome targets by specified dates. The measurable outcome targets will be in the following areas:

- drinking water
- irrigated land area
- energy security and efficiency
- ecosystem health/biodiversity
- water use efficiency
- kaitiakitanga
- regional and national economic growth
- natural character of braided rivers
- recreational and amenity opportunities.

These targets will give the strategy a sense of direction and balance and ensure that all aspects of the solution are advanced in parallel. They will also enable progress with implementing the strategy to be monitored and measured over time. There will be further engagement with stakeholders before the targets are finalised by the end of 2009.

Parallel development

A total solution is required. Piecemeal or fragmented approaches will not work. To effect such a solution a balanced programme of parallel development is required that will look like this:

- in the short term (0-2 years)
 - o setting up governance and implementation structures
 - o establishing environmental limits
 - o developing implementation programmes
 - o developing protocols for actively engaging Ngāi Tahu
- in the short to medium term (0-5 years)
 - o implementing programmes to deliver efficiency gains
 - o restoration of ecological health and functioning
 - o undertaking detailed infrastructure feasibility and investigation
- in the medium to long term (0-30 years)
 - commissioning infrastructure, technologies and practices that will progressively improve environmental, social, economic, recreational and cultural outcomes.

Integrated Management

A total solution will involve integrated management both horizontally across all of Canterbury, and vertically from the locality through to Central Government. This section outlines the proposed structure.

At the locality level 10 water management "zones" are envisaged but not finalised. Each is sufficiently large to enable the management of abstraction from surface and groundwater systems to be integrated with the management of the irrigated areas where the water is used. On the other hand the zone areas are also small enough to avoid becoming remote from local catchment issues or allowing people from outside the relevant area to have a say in matters that are not directly related to their interests. (See Figure 1 below for the proposed water management zones).

We will be holding discussions with those affected in the coming months to finalise the number and boundaries of the zones.

Implementation programmes

Implementation programmes will be developed for each zone and at the regional level. Central government, Ngāi Tahu as tangata whenua, and all relevant stakeholders will be involved in developing the programmes as well as local government. The general public will also be encouraged to influence the development of these programmes.

There will also be regional level of integrated management to deal with regional issues and set the regional context for the zones.

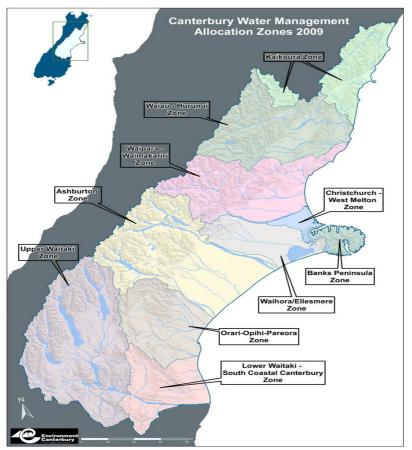


Figure 1: Water Management Zones

The **zone implementation programmes** will address matters such as:

- environmental restoration and development
- land use intensification/reduction
- land use practices
- zone scale infrastructure, and its environmental impact
- reconfiguration of allocations between surface and groundwater
- water brokerage and efficiency improvement
- water quality and quantity
- customary use
- recreational and amenity provision.

The regional implementation programme will address matters such as:

- environmental limits for surface and groundwater quality and quantity
- "at risk" catchment determination in relation to environmental limits and cumulative effects
- protection of natural character, natural features and areas of conservation value, such as braided rivers
- biodiversity issues that cross zone barriers
- water demand and storage and distribution options that cross zone boundaries

- rules to ensure water allocation is managed in the public interest, including levies to fund environmental restoration
- water brokerage, transfer/allocation of consents and charging regimes to encourage reconfiguration of existing consents, and to drive efficiency of water use
- ensuring relevant Iwi Management Plans are taken into account in water management planning.

The programmes will be reviewed every three years and rolled forward. They will avoid over-prescription and instead as far as possible specify performance criteria, such as nitrate leaching rates, within which land owners should operate. Incentives and charging mechanisms, rather than compulsion will be used as far as practicable to deliver change over time.

Water governance structure

At local level a **Zone Water Management Committee** will be established for each zone to co-ordinate the development of the zone implementation programme. Zone committees will comprise some 7-10 members who are locally based or have a special relationship with the zone³. Members will be drawn from Environment Canterbury, territory authorities with an interest in the zone, Ngāi Tahu/runanga, consent-holder representatives and stakeholders, and respected members of the community. A single person may have several different interests. The Chair will be a stakeholder representative appointed by the Committee. In practice, the members of the Zone Committee will need to create networks around them.

This will be the level at which many decisions affecting water management can be made efficiently and effectively.

A **Regional Water Management Committee** is also proposed to handle issues that are common across the region or cannot be managed satisfactorily at zone level. This committee of between 10 and 20 people will bring together representatives of local government, central government nominees, Ngāi Tahu and stakeholders. The Chair would be nominated by the Canterbury regional and district councils.

There is also a need for **national tripartite forum** to address issues that are unlikely to be resolved by the zone and regional committees. These issues include:

- the expression of the rights of Ngāi Tahu as protected by the Treaty of Waitangi, and the operation of a Treaty based relationship over Canterbury's water
- integrating the strategy with water conservation orders, national policy statements, national environmental standards
- other national strategic issues, such as the integration of water allocated for hydro generation and irrigation.

This Forum would be made up of the relevant Cabinet ministers responsible for the national policy issues together with representatives of Ngāi Tahu and the Canterbury regional and district councils.

³ It will also be possible to co-opt ex officio members onto the committee where expertise is required which is not available from locally based people

The water governance structure is summarised in the diagram below.

National	Tripartite Forum	National issues
Regional	Regional Water Management Committee	Regional Implementation Programme
Local	Zone Water Management Committee	Zone Implementation Programme

Water Executive

An executive body will be established to manage the implementation programmes on a day to day basis. The executive will be an active facilitator.

It is proposed that a semi-autonomous executive arm of Environment Canterbury will take on this executive role. A levy will be paid by the water entity to the Water Executive to fund environmental restoration programmes, and to meet a significant proportion of the operating costs of the Executive.

Water infrastructure and services entity

Consideration is being given to setting up a water entity under the auspices of the Canterbury local authorities. We have commissioned PricewaterhouseCoopers to advise on the options for structuring a Water Infrastructure and Services Entity to take on the role of designing, building, financing and operating the larger elements of the regional water storage and other infrastructure and distribution systems. Once this work is complete there will be further stakeholder engagement and public consultation before decisions are reached on the precise form of the entity.

The water entity would have a public service obligation to supply water to maintain surface and groundwater flows to levels laid down in the implementation programmes.

Issues to be covered in the implementation programmes

Ecosystem protection and restoration

Improved environmental flows and water quality standards together with restoration will be a key part of ecosystem protection. A detailed programme of restoration has been developed and is outlined in the strategy.

Investment in new infrastructure

The following short-list of options for infrastructure development and other ways of delivering reliable water to the system has been developed. The key short-listed projects are:

- use of Lake Coleridge for storage
- efficiency improvements in mid Canterbury

- groundwater storage in Central Plains
- Hurunui integrated option
- Lees Valley storage
- Lake Tekapo water for South Canterbury
- extension of Hunter Downs to north.

The detailed hydrological modelling that has been done has demonstrated that it is likely a combination from the above will be able to meet community needs and provide substantially more water for productive purposes.

There are number of strategic issues still to be resolved. In particular, these projects have yet to receive detailed assessments for consistency with the fundamental principles and the targets, and this may rule them out or significantly reduce their benefits from a purely water-use perspective.

Allocation and use of groundwater

Increasing numbers of wells are being sunk for irrigation purposes in the upper parts of the Canterbury catchments because of the unreliability of flows in the foothill rivers. Unfortunately this groundwater abstraction is reducing the flow of water through the groundwater system down to the aquifers in the lowland areas (not to mention the energy costs of pumping deep water). This in turn is reducing flows into spring-fed streams in the lowland areas, and the problem is being further compounded by surface water abstraction in the lowland areas.

This uncoordinated granting of water consents is damaging the ecosystems of the surface rivers and streams, and water quality in the aquifers. Farmers in the lowland areas are also suffering unreliable water supplies in dry years.

Reconfiguration of water consents in conjunction with additional water from storage will be used to solve this problem. This will make it possible to use stored water for irrigation purposes in the upper part of the catchment instead of groundwater, restoring healthy flows in the lowland streams.

Water allocation and charging regime

The Water Executive in conjunction with the water entity will also develop a charging regime to remunerate the investment in infrastructure and enable supply and demand to be managed in an efficient and effective manner. This will be considered by the regional and zone committees for incorporation in the implementation programmes.

A key issue to be resolved in the implementation programmes will be the charging regime to apply to existing consent holders. Clearly this regime will need to have regard to the value of existing water consents.

Land management practices

The potential for improvements to water quality by changing land management practices is being trialled and monitored in a number of catchments. Diffuse discharges of nitrates and other contaminants are highly dependent on water and land management practices and land use.

There are four key processes within the strategy aimed at addressing improvements in land management:

 working collaboratively with sectors and stakeholders to define and implement catchment limits for nitrate and other contaminants consistent with water quality objectives

- primary sector initiatives around improved land management including riparian planting and fencing waterways
- zone implementation programmes to address land-use working in collaboration with primary sector initiatives
- linking land-use practice to access to reliable water from new and improved existing infrastructure.

Water use efficiency

Studies show there are substantial gains to be made in on-farm water efficiency – but it is recognised that there is usually a cost in doing so which farmers will naturally weigh against the benefits before changing.

There are already some incentives to improve efficiency and improvements have been, and continue to be made.

A key part of the strategy is to improve the provision of the necessary signals to consent holders and infrastructure providers. There are three key processes within the strategy aimed at addressing water efficiency improvements:

- linking efficiency requirements to access reliable water from new and, in the medium term, improved existing infrastructure
- zone implementation programmes to address water-use efficiency
- a brokering system that would allow inefficient or unproductive use of water to be "bought out" and the water reallocated for environmental purposes, or for more efficient irrigation uses.
- localised transfer of water allocations between consent holders will continue to be possible, subject to safeguards to prevent unintended consequences for the environment or other users.

Implications for hydro-electricity generators

Co-operation and participation from hydro-electricity generators will be critical to the success of the strategy. For instance, where hydro electricity impacts on the natural character of waterways, adequate mitigation will be essential. As with other consent holders, there is no intention to change consents for hydro-electricity generation without consent-holder agreement.

There could be some positive opportunities to improve integration between the energy and irrigation sectors. Essentially the implementation programmes will constrain how the generators will supply water for irrigation purposes if they choose to do so. It is unlikely to affect the operation of existing consents for electricity generation unless there is agreement to do so by the consent holder.

Auditing and enforcement

Mechanisms will be introduced to improve monitoring performance including:

- audited self-management programmes to encourage farmers and others to monitor and improve their own performance, to demonstrate their cumulative environmental effects are within acceptable environmental limits
- the operation of a performance rating system by Environment Canterbury to assess performance of property owners at below standard/above standard/excellent and publish the results
- reduced water charges for those rated "above standard" or "excellent" this would provide an incentive for "better than compliance" performance
 by abstractors.

Legislative implications

Planning activities will be carried out in "nested" zone/regional/national levels where issues can be allocated to the most appropriate level for consideration while ensuring coherence between the levels.

Overall there will be an increase in pre-planning activity (informal processes) and a reduction in the need for hearings and other formal processes. This should produce better outcomes with less compliance costs.

Existing powers and/or new legislation will be used to ensure the implementation programmes are given appropriate legal status under the Local Government Act and the Resource Management Act, and effectively provide a link between the two Acts.

The key objective will be to provide long term planning stability. The implementation programmes will be social contracts in which all parties agree on a balanced way forward that will enable community and economic wellbeing whilst safeguarding the ecosystems on which they depend. Once the programmes have been put in place stakeholders and investors must both be confident that all elements will be delivered in their entirety. Legal processes that follow in the wake of the adoption of the programmes should not be allowed to undermine this balanced, holistic approach to managing water resources in each zone and across the region as a whole.

Next Steps

This document provides the broad outline of the Canterbury Water Management Strategy's vision for the operation of water management for Canterbury. However there are number of important details still to be decided. These will be resolved in implementation projects which will take each of the elements of the strategy through a design, development and implementation process.

Stakeholders will be engaged throughout this process and the results will be written up in progress papers, which will be published on the website and notified through the e-newsletter. The immediate programme of development is:

- Legal powers discussions with the Government, to be completed by February 2010
- Zone and regional water management committees Once endorsement is gained from the councils and Te Rūnanga o Ngāi Tahu the next move would be the appointment of the zone and regional committees and getting them working by March 2010
- Targets further work with stakeholders, targets to be finalised in December 2009
- Economic assessment refine model and datasets behind it by December 2009
- **Endorsement** of the Canterbury regional and district councils and Te Rūnanga o Ngāi Tahu for the strategy by March 2010
- Water Executive establishment of the executive by February 2010
- "Immediate Steps" ecosystem protection and restoration programme planning underway, to be completed by March 2010

- Regional Policy Statement release revised water chapter for consultation with stakeholders under the Resource Management Act by December 2009
- Environmental limits ongoing implementation of environmental limits (environmental flows and water quality) through RMA plans, developed with community and stakeholder collaboration
- Supply-side arrangements develop a feasibility proposal and business plan/model around a Water Infrastructure and Services Entity by December 2010.

Monitoring implementation of the strategy

Monitoring progress against the strategy's targets will be critical to ensuring that the strategy is able to adapt to changing circumstances and new information, while at the same time maintaining the confidence and trust of all the parties.

Accordingly the Mayoral Forum, in partnership with Ngāi Tahu, will formally review progress with implementing the strategy and delivering outcomes against the targets on an annual basis. The first review will be completed by the end of 2010.

Section 1 Role of the strategy

Need for a strategy

Canterbury's water resources are vitally important to the region and to the nation. Lakes, rivers, streams and aquifers are used for hydro electricity generation, agricultural production and drinking water, as well as for a range of customary and recreational uses.

In addition, water is considered an essential and integral part of the connection between Ngāi Tahu, as indigenous peoples of the region, and their tribal territory. Wai Māori, or fresh water, is considered a taonga⁴ of supreme importance within the Ngāi Tahu worldview. The life-giving and life-sustaining properties of water are intrinsically linked to the spiritual, cultural, environmental and social wellbeing, survival and identity of Ngāi Tahu whānui.

In recent years Canterbury's water resources have been coming under pressure from increasing demands from these various uses. Aquatic health of lowland streams and groundwater quality has continued to decline, there has been a loss of cultural and recreational opportunities, and the availability of water for use by agriculture is becoming less reliable.

Along with number of deficiencies in the execution of the Resource Management Act over many years there has been a lack of clear policy and direction in the management of water, largely as a product of the applicant driven approach to implementation of the Resource Management Act. There is little (or no) meaningful reflection of kaitaikitanga values in formal decision making processes. In order to implement the strategy, local government is faced with difficult challenges within the current legislation framework.

There is now a widely held view among stakeholders and the general public that continuing along the present path for managing water will lead to unacceptable environmental, social, cultural and economic outcomes.

The Canterbury Water Management Strategy is an initiative of the Canterbury Mayoral Forum to provide a strategic response to this situation. The work done by the Forum has demonstrated that there is a way forward that will progressively improve the management and use of water resources to maximise the opportunities for the environment, economy and community of Canterbury.

The problems are complex and multi-layered. Ongoing leadership will be required at local, regional and national levels, and the different interest groups will need to cooperate over a sustained period of years to make it happen.

This strategy therefore provides a long-term direction for the management of all water in the region, combining current and contemplated projects and activities. It will integrate infrastructure, environmental flows, water quality, land-use, water allocation, ecosystem protection and restoration, and demand management.

Key elements of the strategy include a governance framework, use of private sector and community skills and initiative, implementation programmes that will evolve and adapt to changing circumstances, and measurable targets to enable progress to be monitored over time.

.

⁴ Taonga – Treasure, things highly prized and important to tangata whenua.

The status of the strategy

Essentially this is a leadership document. Successful water management will be dynamic. This document is intended to set off a programme of activity which will in turn set off further actions and cumulatively a solution will be arrived at.

The Ministers of Agriculture and Environment have been closely engaged throughout the development of the strategy and have given their support to the strategy development exercise and its general thrust.

The strategy will also serve as a guiding document for ongoing collaboration between Ngāi Tahu and other key decision makers within the territory. As signatories to the Treaty of Waitangi, and indigenous peoples to Te Waipounamu, Ngāi Tahu are acknowledged as having mana whenua⁵ in relation to their traditional tribal territory. The nature of this mana includes, among other rights, kaitiakitanga status in relation to water and waterways throughout the tribal territory.

The Ngāi Tahu Claims Settlement Act 1998 contains a number of mechanisms which seek to improve the effectiveness of Ngāi Tahu's participation in the management of freshwater ecosystems. In addition resource managers have to meet the obligations set out in Part II of the Resource Management Act 1991. Part 2 requires that anyone exercising functions and powers under the Act shall 'recognise and provide for' matters of national importance including "the relationship of Māori and their cultures and traditions with their ancestral lands, water, sites, wāhi tapu and other taonga" (s6). They are also required to have particular regard to kaitiakitanga.

Furthermore the Resource Management Act requires that "in relation to managing the use, development and physical resources", anyone exercising functions and powers under the Act "take into account the principles of the Treaty of Waitangi (Te Tiriti o Waitangi)" (s8).

This document presents an analysis of the scientific data from technical reports and the advice and opinion from public consultation and makes extensive recommendations for change.

The body of the document describes the proposals. To maintain the flow of the strategy in the main body, the detail has been transferred to annexes. The key points of the strategy appear at the front of the document in the executive summary.

Because the subject is complex and the solutions are evolutionary there are significant remaining areas of investigation and planning to be completed. These have been specifically identified in Section 7 (Next Steps) and will be the subject of continuing work until they are resolved.

How the strategy has been developed

The Mayoral Forum, which is chaired by Mayor Bob Parker of Christchurch City Council, comprises the Mayors and Chief Executives of the city and district councils, and the Chairman and Chief Executive of the Regional Council. The Forum has provided overall leadership for the project. The Steering Group, which

⁵ Mana whenua Traditional authority – determined by whakapapa (genealogical ties) and applies to a particular area or resource.

reports regularly to the Mayoral Forum, developed the strategy and recommended it to the Mayoral Forum.

The Steering Group was chaired by Mayoral Forum member Mayor Bede O'Malley (Ashburton District Council) and included representatives of local and central government and tangata whenua and community group representatives including environmental, farming, industry, and recreational interests. The Steering Group was supported by an expert Officials Group drawn from central and local government.

More details of the membership of the Mayoral Forum, the Steering Group and the Officials Group are at Annex A.

The preparation of the strategy has been in four stages:

- the first stage looked at potential demands and availability of water resources, the water resources that would come under most stress, and the reliability, over the long term, of water supplied from natural systems for abstractive use
- The second stage identified potential water storage options in Canterbury and their hydrological feasibility, including the area they could irrigate and their impacts on river flows
- The third stage involved a preliminary evaluation by stakeholder groups of the environmental, social, cultural and economic impacts of the water storage options identified in stage two. This established that to secure community support for new water storage, rigorous scientific and public consideration was required in the following areas:
 - the impacts of land-use intensification and its effects on water quality
 - o mitigation and management systems for water quality
 - ways of safeguarding recreation and ecological values
 - methods for maintaining or improving flow variability and low flows in major rivers
- The fourth and final stage involved further stakeholder and community engagement in the latter half of 2008, and in March and April of 2009, and public consultation on strategic options over May and early June this year. Around 1100 submissions were received with over 100 heard at public sessions by Steering Group members. The responses received played a significant role in the formulation of the chosen approach. Sustainability appraisal of options was carried out.

To inform these various stages of the strategy development a number of strategic investigations were set in train including:

- impact of land use intensification on water quality
- identification of priority ecosystem restoration programmes
- storage options that are most likely to be sustainable
- efficiency and ecological enhancements through integrated water management
- economic modelling of production and ecosystem services
- governance structures for sustainable management.

Vision - what would success look like?

The desired outcome of the strategy has been agreed by the Mayoral Forum as:

To enable present and future generations to gain the greatest social, economic, recreational and cultural benefits from our water resources within an environmentally sustainable framework

If the strategy is successful, the following features should be evident in 10 years:

- people will feel they are being treated fairly and involved in decisionmaking
- allocation decisions will be resolved in most cases without resorting to the courts
- there will be a high level of audited self management, and compliance action will be targeted on a minority of non-complying water users
- ecosystems, habitats and landscapes will be protected and progressively restored, and indigenous biodiversity will show significant improvement
- water quality will be protected and starting to return to within healthy limits for human health and ecosystems
- opportunities to exercise kaitiakitanga⁶ and rangitiratanga⁷ will be operative, and increasing
- opportunities for recreational activities will be returning and improving
- water users will have access to reliable water, which will be used efficiently and productively
- primary production and employment will be increasing, and the net value added by irrigation to the Canterbury economy and the national balance of payments will be increasing
- opportunities for tourism activities based on and around water will be returning and improving, and the net value to Canterbury's economy from these activities will be increasing
- efficiency in the use of energy will be improving and renewable electricity generation will be well integrated with irrigation infrastructure
- rural community viability will be improving and community cohesion will be maintained
- understanding and empathy between rural and urban dwellers will be increasing
- the water management system will be better able to adapt to climate change in the future.

_

⁶ Kaitiakitanga. Traditional guardianship - the active protection and responsibility for natural and physical resources by tangata whenua

⁷ Rangitiratanga - having the mana or authority to exercise the relationship between Māori, and their culture and traditions, with the natural world. Iwi management plans and the active involvement of tāngata whenua in resource management decision- making processes are practical expressions of rangitiratanga

Principles that must be met

Fundamental principles have been developed to underpin the strategy. These are set out in Annex B. They comprise:

- primary principles sustainable management, regional approach, and tangata whenua
- supporting principles natural character, indigenous biodiversity, access, quality drinking water, recreational opportunities, and community and commercial use.

First and foremost our water resource must be sustainable. This means water quality and water levels and flows must be maintained for future generations. Both surface and groundwater must be given equal importance.

Second, the Mayoral Forum has quite deliberately set priorities. So the first order priorities are environment, customary use, community supplies and stock water. The second order priorities are irrigation, renewable electricity generation, recreation and amenity. This prioritisation has been strongly influenced by the stakeholder consultation undertaken to date.

The principles seek a consistent approach across the region, recognising Ngāi Tahu traditional and cultural guardianship to all water and lakes, rivers, waterways and wetlands.

The intention is that the strategy **must** address these principles. Some of the principles will be included in rules or standards, while others will be incorporated into targets.

Section 2 Key challenges

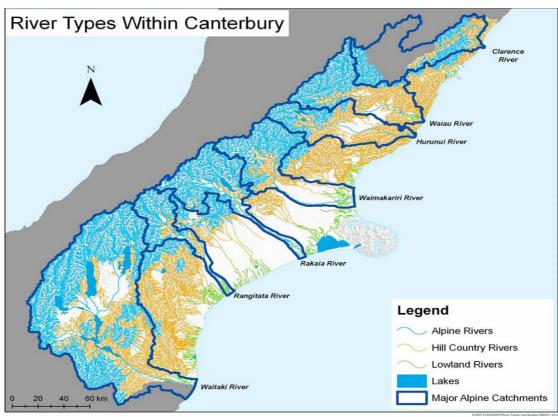
Canterbury's dependence on water

Canterbury is a region with a high dependency on both the quality and quantity of its water.

Water creates and sustains Canterbury's world-famous braided rivers, high country and coastal lakes, and lowland streams and wetlands. The region's groundwater systems provide a high quality drinking water supply to many settlements including its major city, Christchurch, and flows to lowland ecosystems. This aquatic system has developed an ecology that is sensitive to flow variability and the contaminants generated by land use practices in the catchment areas.

There are three main types of river (see Figure 1 below). Firstly, there are the alpine rivers with their upper reaches in the Southern Alps/Ka Tiritiri o te Moana, which are snow-fed and alpine rain-fed. These have early summer peak flows. Secondly, there are the foothill rivers with rain-fed catchments. These have winter peak flows. Thirdly, there are lowland streams that are spring-fed from groundwater.

Figure 1:



Canterbury also has an extensive groundwater system, with aquifers ranging from just below the surface to 300 metres or more deep. These aquifers are recharged from rainfall infiltration with contributions from the alpine and foothill rivers and from other surface water. They eventually discharge into surface water such as lowland springs, wetlands, streams, lakes or directly into the sea.

The seven alpine rivers (those named in Figure 1 above) contribute 88% of the flow from Canterbury's rivers, and are much greater in volume than its foothill rivers. Lowland streams have even smaller flows.

Over recent years Canterbury's agricultural sector has made increasing use of water to increase productivity. The irrigated area in Canterbury is 500,000 ha⁸, which contributed an estimated net \$800 million at farmgate⁹ (see Table 1 below) to national GDP and \$1.1 billion of exports in 2007/08.

Table 1 - Contribution of irrigation to farmgate GDP

Canterbury	Net farmgate GDP	Irrigated Area (hectares)	\$GDP farmgate per irrigated hectare
2002	\$335m	287,000	\$1200
2008	\$800m	500,000	\$1700

The Canterbury region now allocates 58% of total water allocated in New Zealand, and has 70% of the country's irrigated land and 65% of the nation's storage capacity for hydroelectricity. On a relative basis - as a proportion of low and average flows - there is more water abstracted from the foothill rivers and lowland streams than from the larger alpine rivers.

Not only is Canterbury the region with the greatest allocation of water in New Zealand, it is also the region with the highest dependency on irrigation during dry periods. With relatively low rainfall, high temperatures, and strong winds Canterbury experiences high levels of evaporation. These climatic factors are reflected in its "potential evaporation deficit", which is the highest in the country.

Key issues

Pressure on river systems

Environmental flows in Canterbury's rivers need to be maintained if river character, ecosystems and recreational uses are to be protected. The following types of flows need to be considered while retaining the general shape and nature of the flow duration curve over the course of the year:

- low flows river ecosystems can tolerate occasional low flows but if these low flows occur frequently the ecosystems will decline
- flushing flows sufficiently frequent flushing flows (typically about three times the mean flow) are needed to dislodge and prevent build up of algae
- flood flows sufficiently frequent flood flows (greater than once a year) are needed to ensure turnover of gravel in the river bed in order to maintain the braided character of Canterbury's major rivers.

⁸ Environment Canterbury has consented 600,000ha for irrigation. Some consented areas are not irrigated, and some land comes under more than one consent. From satellite mapping, about 80% of this is believed to be irrigated. Agricultural Production Statistics 2007 identify 390,000ha of irrigation in Canterbury.

⁹ Farmgate GDP is almost the same as the revenue minus costs of production, before the value added in processing etc beyond the Farmgate. The \$800m is the sum of the dairy, arable, horticulture and pastoral production in the table, minus the value that would have been produced without irrigation (\$220m) to give a net GDP from irrigation.

Run-of-river takes are near the limit of what can be abstracted while maintaining acceptable flows. Restrictions are already widely in use. Table 2 sets out the number of rivers on restriction during January 2006 for the different river types. The greatest pressure is on lowland streams and this is reflected in restrictions imposed.

Table 2: Withdrawal restrictions during January 2006

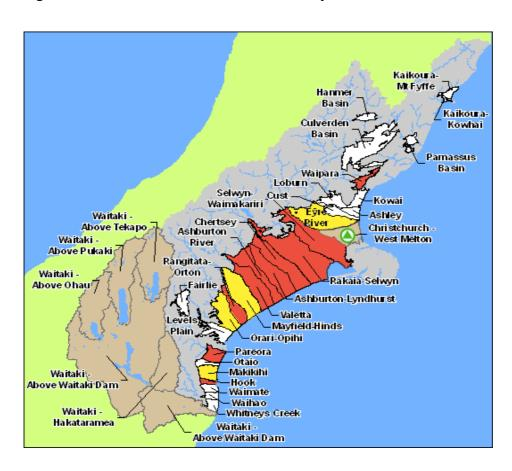
Number of rivers with withdrawal restrictions			
Lowland Streams	28 of 57 on partial or full restriction		
Foothill Rivers	13 of 36 on partial restriction		
Alpine Rivers	2 of 7 on partial restriction		

Pressure on aquifer systems

Groundwater allocation limits and effective groundwater allocations have been estimated for groundwater zones in the Canterbury region and set by way of a variation to the Natural Resources Regional Plan. When the effective allocation exceeds the allocation limit, the zone is considered to be fully allocated and defined as a "red zone".

There are now ten red zones in Canterbury and four "yellow zones", where effective allocation exceeds 80% of the allocation limit (see Figure 2 below).

Figure 2: Groundwater zones for Canterbury



Cumulative effects on ecosystems

Canterbury's many different freshwater ecosystems, from small springs to large braided rivers, groundwater systems, lakes and wetlands, support a diverse range of both habitats and species. The native plants and animals and the landscapes and ecosystems that support them are recognised nationally and in some cases internationally. They also form a fundamental part of the cultural identity and heritage of Ngāi Tahu, of subsequent settlers, and of the Canterbury community today.

Results of monitoring the aquatic ecosystem health in Canterbury lowland streams, indicates declining health (see Annex C) in a number of key areas:

- in lowland and coastal areas, remaining indigenous vegetation tends to occur in small, scattered fragments
- less than 10% of the region's previously extensive wetlands remain
- · there is a general decline in freshwater biodiversity
- in parts of the hill and high country, accelerating land use change and intensification is threatening the important indigenous habitat that remains.

The situation has been exacerbated by a combination of a series of dry winters for the period 2000 to 2005, with low recharge of the aquifers which feed the lowland streams, and increasing levels of abstraction from groundwater. This illustrates the vulnerability of Canterbury's lowland streams with current levels of abstraction.

One of the prime concerns with land use intensification is the potential for water quality impairment, in particular nitrate contamination of surface water and groundwater. Water quality is an important component of freshwater ecosystems but its quality is also critical for its human and stock uses. In 2008/9, 10% of wells monitored by Environment Canterbury had nitrate levels that exceed the New Zealand Drinking Water Standard. Nitrate concentrations in surface waters are also higher than acceptable concentrations based on criteria for toxicity to fish and the avoidance of nuisance plant growths.

Cultural health of waterways

In 2007, over 100 freshwater sites from over 20 catchments throughout the South Island, including 13 within the Canterbury region, were assessed using Ngāi Tahu's State of the Takiwā tool. From the assessments, the cultural health of freshwater in Te Waipounamu across selected sites was rated as moderate to poor.

Major issues influencing this result include intensive catchment modification and land-use and the widespread loss of native riparian vegetation that can provide a buffer against land-use and habitat for valued species. Obvious point and non-point source pollution along with a lack of water quantity were also noted as issues across the majority of sites.

The study established that the greatest issue facing waterways in Te Waipounamu is the protection, restoration and enhancement of native riparian (river bank) vegetation to provide greater habitat for taonga bird and fish species as well as providing a buffer from intensive land-use. Greater awareness of the food gathering quality of waterways and the development of a national standard for freshwater food gathering is also important, as well as achieving a greater focus on measuring and accounting for cumulative effects of non-point source pollution and water abstraction, particularly from agriculture.

Water use efficiency

As water availability is coming under pressure, it is important to consider the efficiency of water use for irrigation purposes from a demand management perspective. Improvements in the efficiency of water use would enable existing water allocations to be used to restore river flows and groundwater recharge, reducing the extent to which investment would be needed in water storage facilities, with their inherent environmental and social impacts and high capital costs.

There are some substantial efficiency gains that can be made by addressing efficiency at property, scheme and catchment scale in an integrated way. The key is to improve the reliability of the supply so that the availability of water can be matched more precisely to the needs of the crop or pasture being irrigated. This in turn encourages greater investment in improving efficiency of water use on farms. Recent development on farms served by the Rangitata Diversion Race has demonstrated the benefits.

In town or city supplies there is potential to reduce consumption. Christchurch has a relatively high per capita consumption of water, which can be addressed through supply-side management (such as leaking control) or demand-side management (such as incentives for water-efficient devices)¹⁰. Stock water systems are another area where there is potential for efficiency improvements, particularly when the design of these delivery systems is incorporated into irrigation infrastructure.

Stage 4 of the Canterbury Strategy Water Study illustrated the potential gains from a combination of property, scheme and catchment efficiency measures for mid- Canterbury. The study found that if all efficiency gains were realised then the size of storage needed to provide reliable irrigation to the district is one-third of that needed if no efficiency gains were made.

Achieving these benefits will require a far more substantial improvement in the scale and extent of efficiency than is currently occurring.

Future trends

Reliability of the supply of agricultural products to customers overseas and environmental integrity are likely to be increasingly important factors in New Zealand exports in the future. New Zealand will increasingly need to seek a higher price for each unit of production. Providing the quantity and quality of product the market seeks, with the level of environmental integrity demanded in that market, will be vital in the years ahead.

However, projections of climate change suggest:

- generally more variable rainfall within any year (and therefore further reductions in reliability)
- increases in summer temperatures (and therefore increased evaporation and irrigation demand)
- decreases in winter rainfall on the east coast (and therefore a decrease in groundwater recharge from rainfall)
- increases in rain in the Alps and less snow (and therefore reduced summer base flows and greater variability of flows in alpine rivers).

¹⁰ Christchurch City Council Water Supply Strategy 2009

Thus, on the demand side, the region will become drier and need more irrigation simply to maintain existing outputs from the land. On the supply side, the natural systems for delivering water will become less reliable and therefore less able to support current levels of output.

Furthermore, there are increasing expectations in relation to environmental quality, integration of kaitiakitanga across all areas of water management, increased recreational and cultural opportunities, further irrigation and land use intensification, and additional renewable energy generation.

If current trends are allowed to continue, therefore, the pressures on Canterbury's water management system will increase. Figure 3 below summarises what the worsening future supply and demand situation if current trends continue.

50 0 50 100 Kilometers

Clarence

Waiau Coasta Kaikoura

Hurunui

Ashley Waipara

Rangitata

Ashburton

Selwyn

Selwyn

Opihi-Orari

Coastal South Canterbury

Figure 3: Summary Map of Supply and Demand Situation in Canterbury (Source: Stage 1 Canterbury Strategic Water Study)

Legend

Striped blue - Demand can be reliably met from groundwater

Striped green - Demand can be reliably met from groundwater with the proviso that there is some plains irrigation which enhances recharge

Blue - Demand can be reliably met from run of river supply

Green - Unreliable run of river. Supply/demand ratio in worst irrigation season >1. Minimal storage needed.

Yellow - Supply/demand ration in worse case year >1. Moderate storage needed. Require river flows outside irrigation season to fully replenish storage.

Orange - Average annual supply/demand rate >1. Storage possible but less likely. Large storage required which would not fully replenish every year.

 ${\bf Red}$ - Average annual supply demand ratio <1. No amount of storage replenished from within the zone can provide for the demand.

 $\mbox{\bf Grey}$ - There is insufficient data to compare with demand

Implications of further land use intensification

Irrigation development has the potential to deliver significant long term economic growth to New Zealand. Primary production accounts for over 70% of New Zealand's exports. Improved reliability in the supply of water to existing irrigated areas will also lead to an increase in the value added by the regional economy. An additional 215,000 hectares of irrigated land in Canterbury would produce an increase of over \$1.5 billion in value added and around \$750 million in household income each year.

Potentially the region has enough water to meet a significant increase in irrigation demands and environmental in-stream flow and groundwater recharge requirements. This could be achieved through more efficient use of existing water allocations and storage of water from alpine river catchments at times when there are sufficient flows available.

Water quality impairment issues

A key concern for this strategy is managing those sources of pollution that arise from land use intensification and are difficult to pinpoint to an individual property or source location. Of particular concern are nitrate, phosphate and bacterial contamination of ground and surface water, for example in the Upper Waitaki.

A recent strategic investigation study (Bidwell et al) has investigated the likely change in nitrate leaching with various development scenarios in Canterbury. Modelling of nitrate leaching from existing land use was carried out which correlates well with the field monitoring of nitrate concentrations in groundwater. The modelling shows, if all potentially irrigable land was irrigated, there would be a substantial increase in the areas where the drinking water standard for nitrate of 11.3 mg/L is exceeded (see Figures 4 and 5 below). This also has implications for surface waters that are fed from groundwater.

Steady state conditions with existing land use

Shallow Groundwater Nitrate Concentration

0-2 mg/L
2-4
4-6
6-8
8-10
10-12
12+
1:1,000,000

Figure 4: Nitrate modelling – current land use

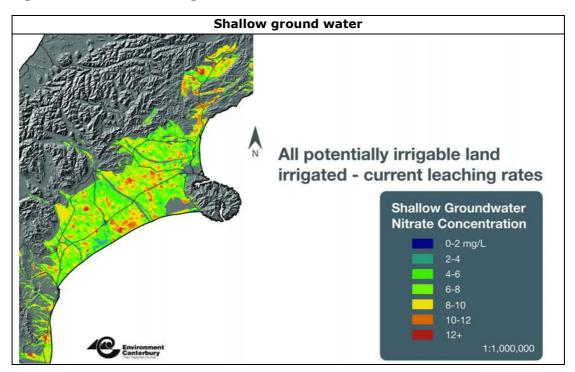


Figure 5: Nitrate modelling – full intensification of land use

The groundwater systems have a limit on how much nitrogen (or other contaminants) can go into them before drinking water standards and surface water quality is exceeded. If there are to be substantial increases in land-uses associated with nitrogen leaching, then there must be a corresponding decrease in nutrient leaching from existing land.

Figure 6 below shows the modelling results for full intensification of irrigable land assuming a 20% reduction in nitrate discharges is achieved through improved land management practices.

This illustrates a clear trade-off between intensification of land-use and the management of nutrients on all land. Since it is technically and economically feasible to achieve a 20% reduction in nitrate discharge rates, the modelling suggests it will be possible to substantially increase agriculture output while maintaining groundwater quality within acceptable limits as long as nitrogen inhibiting technologies are applied across the region.

To achieve this outcome will require existing users of water as well as new users to adopt the improved land management practices. Land-use practice is changing and there are technologies available such as active nutrient management in arable farming and nitrogen inhibitors in fertilisers that have potential to reduce nitrogen inputs to groundwater. Use of spray irrigation similarly reduces leaching.

Shallow ground water All potentially irrigable land irrigated - 20% reduction in leaching rates for all land uses **Shallow Groundwater Nitrate Concentration** 0-2 mg/L 2-4 4-6 6-8 8-10 10-12 1:1,000,000

Figure 6: Nitrate modelling – full intensification with a 20% reduction in discharge rates

A significant issue for water management in Canterbury, therefore, will be the need for integration of land use with water quality and quantity, requiring close co-operation between the regional council, territorial authorities and the primary production sector.

Infrastructure issues

With the current inefficiencies in the use of water, a huge investment in infrastructure would be needed to provide enough water to restore environmental flows to surface and groundwater systems, ensure reliable supplies for existing users, and deliver additional water for further land use intensification. Even if resource consents could be obtained for new infrastructure on this scale it would be uneconomic to build. The high costs of financing the investment would price Canterbury's agricultural products out of international markets.

To be viable, therefore, new infrastructure must be introduced in conjunction with much more efficient use of water, both by existing users **and** new users. This will reduce the scale of new infrastructure that has to be built to manageable levels. Mechanisms will also be needed to encourage water to be transferred from low value use to uses that will produce the highest return to the economy.

A further issue is the irrigation industry's capacity to finance, build and operate the next generation of storage and distribution infrastructure. Current attempts to build new water storage facilities and distribution systems - as a way of providing additional, reliable water - are being stymied by the risks associated with obtaining the necessary resource consents and the high up-front capital costs.

There are 34 irrigation schemes in Canterbury over 500 hectares. Most of them were originally funded with substantial public sector capital assistance. They are relatively small and were established with the needs of particular catchments and localities in mind. As currently configured their governance and funding structures are not generally suited to achieving the economies of scale which will be necessary if the infrastructure investment is to be economically viable, nor to providing environmental flows and the other features that will make them environmentally acceptable.

To deliver the next generation of irrigation schemes in Canterbury, new ways must be found to harness the knowledge and experience of existing irrigators in conjunction with external world class engineering, financial and management resources.

Will the current approach address the problems and deliver the desired outcomes?

The current method for allocating water requires property owners to seek resource consent under the Resource Management Act. Applications are assessed for their individual effects on the environment and other water users and consent conditions are imposed to mitigate adverse environmental impacts.

While there was a surplus of water available for allocation, this was a reasonable basis for water allocation. However, in Canterbury, where water availability has become rapidly constrained, and cumulative environmental effects are already at unacceptable levels, the current applicant-driven method of allocation is no longer able to deliver satisfactory outcomes. An example of this is the large number of consents granted in recent years to abstract groundwater from aquifers under Canterbury plains, and the knock-on adverse effects these have had on the flows in spring-fed lowland streams.

Regulatory action to deal with these problems in Canterbury has proved ineffective and is imposing high compliance costs on the public and the productive sector. The adverse affects are invariable more than "minor" and therefore under the Resource Management Act involve legal proceedings.

Increasingly the system is becoming highly adversarial. This, more than anything, is an illustration of the breakdown of trust and confidence between environmental/conservation and farming/irrigation interests in the context of unprecedented pressure on the water resource and the lack of a clear strategic approach to water management. A very important part of this strategy is to improve the collaborative input of stakeholders to the integrated management of Canterbury's water resources.

The fundamental problem is that the effects-based, first-come/first-served water allocation process allows existing consent holders to use water resources up to their allocation. There is little incentive for them to "make room" for further development by rationalising their consents and becoming more efficient in their use of water and land management practices.

Given Canterbury has reached this point, continuation with the current allocation system will hinder the ability of the collaborative governance approaches put forward in this strategy to restore the necessary trust and confidence, and so deliver the strategy in timely manner.

Paradigm shift needed in water management

It is now widely recognised in Canterbury that there is a need for new paradigm in the way water is allocated and managed. There is capacity for further development but it will require existing users and new users to improve the way they use water.

The key changes will be:

- a shift from effects-based management of individual consents to integrated management based on water management zones
- management of the cumulative effects of water abstraction and land use intensification
- water allocation decisions that address sustainable environmental limits and climate variability
- actions to protect and restore freshwater biodiversity, amenity values and natural character.

Regulatory action to deal with environmental problems will need to be complemented with incentive mechanisms that progressively drive efficiency in the use of water and responsible land management practices.

The key incentive mechanism will be the availability of reliable water from new storage and distribution infrastructure. However, this must not be over-allocated for production purposes, as some water resources have been in the past, but instead used to achieve balanced outcomes:

- restoring environmental flows to surface and ground water systems
- providing reliability of supply of water in exchange for investment in efficient irrigation systems and improved land management practices
- generating revenue to fund environmental restoration and ongoing ecological, recreational and cultural development.

In particular, protection of ecosystems, recreational and customary uses, and environmental conservation can no longer be seen as "add-ons" to development, but mainstream elements of a sustainability agenda.

What are the risks?

This strategy seeks to integrate the processes of water management, making them more effective and restoring trust between the parties involved. It is imperative stakeholders and the public have confidence that fundamental changes are being made to regulatory and economic mechanisms to ensure the water from new storage will be used in a way that:

- protects and repairs the environment
- balances economic growth with social and cultural needs
- makes effective and efficient use of the resources employed.

The key to success will be building public and stakeholder confidence that the various strands of the strategy will be implemented in an integrated manner, in particular:

- influencing the Government's reforms to the Resource Management Act to provide a mandate for integrated management of water in Canterbury and to speed up the implementation of the strategy
- genuinely involving and engaging Ngāi Tahu
- ensuring that environmental protection and restoration will happen
- reassuring consent holders that existing water allocations will not be forcibly removed
- providing leadership on the development of water infrastructure and securing agreement to a combination of options that will meet legislative requirements and satisfy stakeholder expectations
- attracting finance to fund infrastructure with high up-front costs
- managing a smooth transition to a strategic approach for allocating water, including risks around major water allocation decisions that are under consideration
- avoiding heavy administrative and compliance costs on water users and general ratepayers.

The remaining sections of this document explain the options the Mayoral Forum has considered for managing these risks, and the strategic approach that has been adopted to achieve the desired outcomes and meet the fundamental principles.

Section 3 Achieving the vision

Options considered

The collaborative work done by the Mayoral Forum in developing the Canterbury Water Management Strategy suggests there is now a willingness among stakeholders to work together to deliver a strategic approach.

The current emphasis on applicant initiative and regulation of effects under the current Resource Management Act framework will be replaced with a strategic, collaborative approach which will include the following key elements:

- restoration and repair of habitats and ecosystems
- restoration of river flows where they have fallen below acceptable levels as a result of over-allocation
- managing the cumulative effects of land use intensification within environmental limits that can be adapted to changing circumstances over time
- incentives, transferable permits, brokerage, charges and other economic mechanisms to encourage more efficient and productive use of existing water allocations, improved land management practices, and a better balance in abstraction between surface water and groundwater
- a co-ordinated plan for increasing water storage and supply to improve river flows for environmental, recreational and cultural purposes, to minimise impacts on outstanding natural features and landscapes, and to reduce planning risk for investors
- audited self-management systems to encourage water consent holders and others to monitor and improve their own performance.

Strategic options

A combination of interventions will be required to achieve the desired outcome and the fundamental principles. With this in mind, four alternative strategic options (A, B, C and D) were discussed with stakeholders in March and April of 2009 and, following stakeholder feedback, they were refined for public consultation in May and June. (See Annex D for details of consultation exercise.)

Option A - Business-as-Usual (the base case)

This option would make use of the current Local Government Act and Resource Management Act methods, processes and approaches. This would be an applicant-driven approach, based on trying to prevent adverse effects. There would be:

- a tightening of some requirements for the future, particularly for protection of the environment
- no integration of development proposals ad-hoc development would take place as and when developers were ready
- a mixture of statutory, industry and community initiatives, all of which would seek to protect the environment and manage infrastructure.

Option B - Advance environmental protection then infrastructure development

This option would addressing degraded environments, waterways under pressure from abstraction and decline in threatened species, <u>before</u> consideration was given to future major infrastructure development.

In the short-term the focus would be on:

- · setting environmental limits
- initiating restoration, recovery and repair of environmental values
- improving efficiency of water use for existing consents

In this option infrastructure development would only happen once agreed environmental values were secure and compliance with environmental limits could be demonstrated.

Option C – Reconfigure consents and infrastructure to provide further water for irrigation and to improve reliability of supply while looking to protect and enhance the environment.

Unlike strategies A, B and D this strategy would take the opportunity to reconsider existing consents and operation of infrastructure, and redistribute water across the region for both surface and groundwater.

Environmental flows, water quality standards, catchment limits for nutrients and sediment, and demand management would all be advanced as part of the reconfiguration of consents and infrastructure.

Option D – Advance infrastructure development alongside environmental repair and protection

This option would create an infrastructure platform involving storage of water of sufficient scope to meet the water needs to achieve production, agriculture, recreation and environmental values. It would aim to design the best "plumbing" arrangement for parts of the region by increasing the supply of usable water to alleviate short-term supply concerns while addressing drinking water, biodiversity, recreational and ecological concerns as part of any development proposals. In this option:

- there would be a new set of requirements for any new infrastructure development relating to environmental limits, efficiency, recreational enhancement, biodiversity initiatives and land-use management
- there would be a more reliable water supply created through storage with earlier economic growth compared to other options, leading to more capacity to fund and provide water.

Difference between the options

Unlike Option A, the three alternative strategic options (B, C and D) would involve a significant degree of coordination and evolution of governance. The differences between Options B, C and D are largely around the priority given to the three elements of an approach. The options can be characterised as **Environment led** (Option B); **Efficiency led** (Option C); and **Storage led** (Option D).

"Coordination" in this context does not mean the elimination of private sector initiative. Instead the aim would be to provide a framework that would reduce unmanageable risks and uncertainties for all participants.

Nor does a co-ordinated approach imply risk transfer from the private sector to the public sector. Instead a coordination process is needed that would allow regulators, investors, water users and other stakeholders to work together to manage risks, and identify "win-wins" and reasonable trade-offs.

Sustainability appraisal

The four options were subject to a Sustainability Appraisal by the Steering Group and officials Group (technical Advisors) using a framework developed by Sadler and Ward (2008)¹¹ to reflect New Zealand institutional arrangements. The framework is founded on four pillars of sustainability (social, economic, environmental and cultural) which correspond to the four well beings of the Local Government Act.

The appraisal was conducted as a two day workshop. Participants reviewed evaluation criteria and scale descriptions on a 5 point scale (from -2 strong negative impact to +2 strong positive impact with the neutral position 0 representing the status quo). Once the evaluation criteria had been amended, each group was asked to identify points on the five-point scale that represented an acceptable minimum position for the four pillars (quadruple bottom line) and a desirable objective position (quadruple top line).

The four options were then scored against the amended evaluation criteria. Some of the key findings of this appraisal were as follows:

- The bottom line is higher than Option A Business as Usual
- Option B (environment-led) scores well on environmental criteria but is below the bottom line on economic criteria
- Option D (storage-led) scores well on economic criteria but is below the bottom line on environmental criteria
- Option C (efficiency-led) scores above the bottom line on nearly all criteria.

When considered at the sub-regional level the workshop participants considered that combinations of Option B, C and D were most likely to achieve sustainability at the sub-regional level.

More details about the Sustainability Appraisal are given at Annex E.

Outcome of consultation and engagement with stakeholders

Around 1100 submissions were received in response to the public consultation exercise – see Annex F for details. For the most part the submissions recognised there is a serious problem and a need to find a solution. Submitters did not appear to be strongly polarised – for instance along rural and urban lines. There was strong support for Options B and D, with Option C a strong second choice. A key point to emerge from consultation was the strong consensus in favour of a

¹¹ Sadler, B. Ward, M. and Frame, B (2008), A Framework for Sustainability Appraisal in New Zealand. Landcare Research Contract Report LC0708/090.

coordinated, collaborative approach that would combine the best features of all the options.

Accordingly the Mayoral Forum released a revised strategic approach in early September 2009, involving the following parallel strands of activity:

- · explicit recognition of environmental limits
- programmes to restore ecological health and functioning to sustainable levels
- development of infrastructure, technologies and practices to progressively deliver improving environmental, social, commercial, recreational and cultural outcomes for Canterbury
- evolution of water management structures to enable local government to better integrate the management of water resources to meet the challenges identified.

The first two points (environmental limits and ecological restoration) are a precondition for making progress on the third (sustainable development of water resources). The fourth (integrated management) will provide for a more collaborative and effectively regulated approach.

The strategy is holistic in its approach rather than sequential because:

- reliable water can be used to incentivise more efficient irrigation and land management practices, and so improve river flows and groundwater recharge
- no further allocation will be permitted in "at-risk" areas and, where there are serious threats to the environment, regulatory action to review consents may have to be taken
- all parties have an interest in minimising the environmental impacts, especially in areas with conservation values
- the degree of success in implementing efficiency and reconfiguration measures will determine how much new infrastructure will be needed, and at what cost
- the holistic approach is consistent with a Ngāi Tahu worldview, which, as articulated in the Te Rūnanga o Ngāi Tahu Freshwater Policy, states "Water is a holistic resource. The complexity and interdependency of different parts of the hydrological system should be considered when developing policy and managing the water resource".

Given the inter-dependencies between these factors – and the long lead times for planning of infrastructure – it is vital that water infrastructure planning proceeds in parallel with measures to improve water use efficiency, water quality and biodiversity.

There was further engagement from stakeholders during October. A further 70 detailed submissions were received. Overall there was strong endorsement of the approach set out above, though there were some reservations about the details, for instance the number and size of the implementation zones, and the relationship of the implementation programmes with existing Resource Management Act processes. The key issues raised by stakeholders are summarised in Annex F, along with the Steering Group's responses. Many of the issues will be the subject of ongoing engagement with stakeholders over the next few months. This is discussed in more detail in Section 7.

Strategic approach and targets

To effect a total solution a balanced programme of parallel activities is required that will look like this:

- in the short term (0-2 years)
 - o setting up coordination and delivery structures
 - o establishing environmental limits
 - developing implementation programmes (these are described in Section 4)
 - developing protocols for actively engaging Ngāi Tahu in the exercise of their kaitiakitanga role
- in the short to medium term (0-5 years)
 - o implementing programmes to deliver water use efficiency gains
 - o restoration of ecological health and functioning
 - o undertaking detailed infrastructure feasibility and investigation
- in the medium to long term (0-30 years)
 - commissioning infrastructure, technologies and practices that will progressively improve environmental, social, economic, recreational and cultural outcomes.

The strategy will focus on delivering a balanced set of quantified outcome targets by specified dates. The measurable outcome targets will be in the following areas (draft targets are set out in detail in Annex G):

- drinking water
- · irrigated land area
- energy security and efficiency
- ecosystem health/biodiversity
- water use efficiency
- kaitiakitanga
- regional and national economic growth
- natural character of braided rivers
- recreational and amenity opportunities.

The draft targets have been developed in consultation with environmental, conservation, farming and irrigation interest groups. They will give the strategy a sense of direction and balance and ensure that all aspects of the solution are advanced in parallel. They will also enable progress with implementing the strategy to be monitored and measured over time.

The targets will be finalised by the end of 2009 following further engagement with industry and environment stakeholders. One issue that will need to be decided is the extent to which the targets will be mandatory or aspirational in the way they affect the implementation of the strategy.

Section 4 Coordination and delivery framework

Implementation drivers

Consultation with the stakeholders and the general public has shown a strong preference for a "mixed economy" approach to implementing the strategy. This will mean developing a coordination framework that works with the grain of market forces to provide incentives to drive efficiency and innovation within the Resource Management Act's regulatory framework. The Mayoral Forum has therefore adopted this approach, which it believes will be far more effective than the alternatives of "laissez faire" reliance on market forces, or heavy handed regulation.

A list of key drivers for the proposed coordination framework of water and land management is set out below.

Strategic drivers

Canterbury Water Management Strategy - its chosen strategic option and its fundamental principles

Treaty of Waitangi partnership – Ngāi Tahu rights as protected under the Treaty of Waitangi

Resource Management Act reforms - outcome of Phases 1 and 2 of the reforms to the Resource Management Act 1991

Other **national strategic issues** – such as the Government's energy policy and water conservation orders.

Operational drivers

Collaboration – implementation to be developed collaboratively by local and central government, Ngāi Tahu as tangata whenua, and stakeholder interest groups, with the general public to be given the opportunity to influence the development of the programmes

Knowledge – implementation to provide for sharing of knowledge and scientific evidence so that all participants can work off a common factual base

Subsidiarity – individual consent holders, user groups, communities and stakeholders to be empowered to resolve issues and develop implementation programmes at the lowest practicable level in the coordination hierarchy

Restoration – implementation to actively promote improved ecological health and functioning in degraded and over-allocated catchments

Reliability – implementation to ensure the water and land management system operates reliably in delivering improving social, economic, recreational and cultural benefits while cumulative environmental impacts remain within acceptable limits

Dynamic/flexible – implementation to provide a robust framework that will encourage innovation in the use of technologies and practice, leading progressively to better outcomes

Efficiency – implementation to signal opportunity cost of inefficient use of water and energy use, and the assimilative capacity of natural systems through charges, incentives and other mechanisms

Confidence – water users, investors, stakeholders and the public to have a high a level of confidence that implementation programmes will be delivered in their entirety, and effectively enforced.

Whilst all of these drivers are important, one stands out and that is collaboration. The public consultation document asked submitters whether they thought such an approach is important – 85% said it was. This same sentiment dominated stakeholder discussions. Stakeholders, whether environment or production-driven, repeatedly asked that they be given the opportunity to resolve their differences and find solutions together. They demonstrated a strong sense of confidence that this will be possible.

The collaborative governance model needs to be contrasted to other governance models for resource management (Ostrom, 1990):

- the "leviathan model" where a central agency manages the resource this is similar to the old Ministry of Works approach in New Zealand
- the "property rights model" where the resource is allocated incrementally with conditions that are specific to the individual allocations – this is similar to current approach in Canterbury.

Instead the strategy proposes an approach in which zone collaborative management is the foundation.

Integrated water management

Accordingly, under the proposed approach (more details at Annex H):

- implementation programmes will be developed to implement environmentally sustainable limits and targets on water use efficiency and reconfiguration
- activities to restore ecological health and functioning will be instituted in accordance with the planned timetable outlined the targets
- incentives will be provided to progressively improve the efficiency of water use, reconfigure allocations in accordance with the relevant implementation programmes, and implement environmentally responsible land management practices
- measures to address water quality and the impact on it of land use practices will be implemented
- localised transfer of water between consent holders will continue to be possible, subject to safeguards to prevent unintended consequences for the environment or other users.
- investment in new infrastructure will be guided by the implementation programmes, which will identify options for additional storage including integrated development of hydro electricity generation and irrigation infrastructure
- activities and processes to provide for kaitiakitanga will be identified and instituted in accordance with the targets
- applications for resource consents under the Resource Management Act that comply with the relevant implementation programme will avoid the need to revisit matters that had already been approved in the programme
- self-monitoring, auditing and reporting will ensure a level playing field for the users and suppliers of water within the set environmental limits
- ongoing establishment of environmental limits through RMA plans

 a blend of regulatory and market mechanisms, and voluntary approaches will be used.

This approach has some challenges, notably:

- the capacity of Local Government and Ngāi Tahu to fully integrate Tangata Whenua provisions
- the development of implementation programmes will require a willingness by all parties to accept reasonable trade-offs after first order priorities are met. This will be a challenge given the scale and complexity of Canterbury's water system. However there will be an incentive for cooperation because the status quo is unattractive to most stakeholders
- there will be a cost in developing the implementation programmes which would have to be recovered from water users and/or ratepayers.
- the implementation programmes will need to be given appropriate status under the Local Government Act and the Resource Management Act
- incentives for existing users to reconfigure water allocations and phase out inefficient systems will, in some cases require a new revenue stream.

Water management zones

It will be important to develop a planning system that is matched to the spatial scale of the resources to be managed. Where there are decisions relating to take and use of water then the areas from which water is taken, and the areas in which the water is used would be the appropriate scale. Where the decisions relate to multiple catchments and groundwater zones, such as the allocation of water from strategic storages, then the decisions should be made at the regional scale.

Local water management

Canterbury's catchments cannot be managed in an integrated fashion because groundwater zones can overlap surface water catchments. For example, the Culverden groundwater basin overlaps the Hurunui and Waiau catchments. There are also inter-basin transfers, for example the Rangitata Diversion Race scheme takes water from the Rangitata for use in the Ashburton catchment and discharges excess flow to the Rakaia.

The zone areas will need to be sufficiently large to enable the management of abstraction from surface and groundwater systems to be integrated with the management of the irrigated areas where the water is used. On the other hand the zone areas will need to be small enough to avoid becoming remote from local catchment issues or allowing people from outside the relevant area to have a say in matters that are not directly related to their interests.

Ten water management "zones" have been proposed initially - see Figure 7 below for the details. A number of well argued submissions were received during October requesting changes to these initial proposals. We recognize the need to consider these suggestions very carefully. Accordingly, the Steering Group will be holding discussions with those affected in the coming months and the precise design will be finalised following this further engagement in the areas concerned.

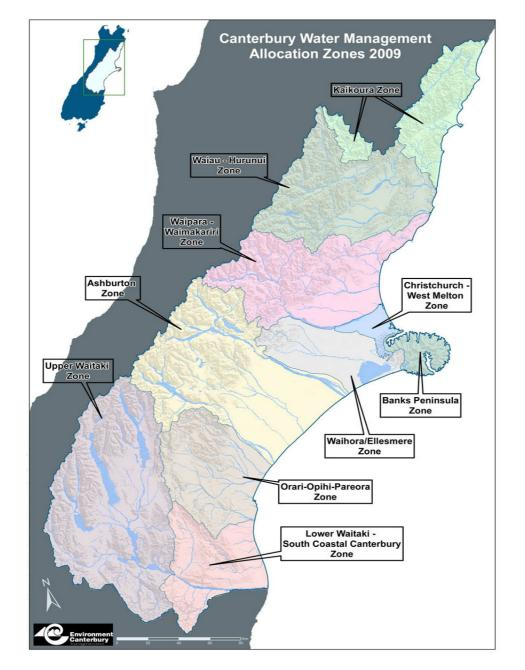


Figure 7: Canterbury Water Management Allocation Zones 2009

Regional water management

To successfully implement the strategy, there are four key tasks that need to be undertaken at the regional level. These are:

- resolution of issues that cross zone boundaries
- allocation of water from strategic storages for the various uses including maintaining river flows and groundwater recharge within acceptable limits, providing reliability of supply to existing users, and delivering water to newly irrigated land.
- definition of "at-risk" areas for which further consents should not be processed until effective zone water and land management arrangements are in place (for example, areas where groundwater quality limits have exceeded or are projected to exceed water quality standards)

 development of charging regimes that recognise the public interest in water.

These key controls should provide incentives and constraints for integrated management at zone level to work with minimal interference from the region.

Implementation programmes

The implementation programmes will be developed at zonal and regional levels. Central government, Ngāi Tahu as tangata whenua, and all relevant stakeholders will be involved in developing the programmes as well as local government. The general public will also be encouraged to influence the development of the programmes.

There are a number of key requirements that need to be met:

- decision making frameworks must be matched to the geographical scale needed for the decision - for example if the cumulative effects of land use practices create water quality problems at the catchment scale then this will be translated into land use practice requirements at the property level
- information provision for decision making and management must be structured so that the information is available to all stakeholders in a time frame needed for resource management, and can be audited for its authenticity - for example, in managing the flow regime in a river, the real-time measurement of individual takes, the combined take and the instantaneous flow in the river should be available to all water users and the regulator
- the use of audited self management¹² must be developed to enable the reduction in compliance costs to be achieved through applying the subsidiarity principle.

The **zone implementation programmes** will address matters such as:

- environmental restoration and development
- economic development, land use intensification/reduction
- land use practices
- wastewater discharge
- zone scale infrastructure, and its environmental impact
- reconfiguration of allocations between surface and groundwater
- water brokerage and efficiency improvement
- water quality and quantity
- customary use
- recreational and amenity provision
- commercial use.

¹² Note that this is not self regulation or voluntary compliance

The regional implementation programme will address matters such as:

- environmental limits for surface and groundwater quality and quantity
- "at risk" catchment determination in relation to environmental limits and cumulative effects
- protection of natural character, natural features and areas of conservation value, such as braided rivers
- biodiversity issues that cross zone barriers
- water demand and storage and distribution options that cross zone boundaries
- rules to ensure water allocation is managed in the public interest, including levies to fund environmental restoration
- water brokerage, transfer/allocation of consents and charging regimes to encourage reconfiguration of existing consents, and to drive efficiency of water use
- ensuring relevant Iwi Management Plans are taken into account in water management planning.

The programmes will be reviewed every three years and rolled forward. They will avoid over prescription - for instance telling land owners what type of crops to grow, or whether and when to switch into or out of dairying etc. The programmes will as far as possible specify performance criteria, such as nitrate leaching rates, within which land owners should operate. Incentives and charging mechanisms, rather than compulsion will be used as far as practicable to deliver change over time.

Governance arrangements

Water management committees will set up to develop, adopt, monitor and review the proposed water & land implementation programmes. The committees will develop the implementation programmes collaboratively so that they have a broad measure of stakeholder support – locally, regionally and nationally.

At local level a **Zone Water Management Committee** will be established for each zone to co-ordinate the development of the zone implementation programme. This will be the level at which many decisions affecting water management can be made efficiently and effectively.

Zone committees will comprise some 7-10 members who are locally based or have a special relationship with the zone¹³. Members will be drawn from Environment Canterbury, territory authorities with an interest in the zone, Ngāi Tahu/runanga, consent-holder representatives and stakeholders, and respected members of the community. A single person may have several different interests. The Chair will be a stakeholder representative appointed by the Committee. In practice, the members of the Zone Committee will need to create networks around them.

A **Regional Water Management Committee** is also proposed to handle issues that are common across the region or cannot be managed satisfactorily at zone level or through joint working between them. This committee of between 10 and 15 people will bring together representatives of each of the zone committees,

¹³ It will also be possible to co-opt ex officio members onto the committee where expertise is required which is not available from locally based people

local and central government nominees, Ngāi Tahu and other stakeholders. The Chair will be nominated by the Canterbury regional and district councils.

There is also a need for **national tripartite forum** to address issues that are unlikely to be resolved by the zonal and regional committees. These issues include:

- the expression of the rights of Ngāi Tahu as protected by the Treaty of Waitangi, and the operation of a Treaty based relationship over Canterbury's water
- integrating the strategy with water conservation orders, national policy statements, national environmental standards
- other national strategic issues, such as the integration of infrastructure for hydro generation and irrigation.

We therefore propose a national level forum that would involve the relevant Cabinet ministers responsible for the national policy issues together with representatives of Ngāi Tahu and the Canterbury regional and district councils.

Water Executive

As explained above, the water governance structure will not exist as a separate organisation as such, but will comprise committees operating in an integrated fashion at zone, regional and national levels. It is envisaged that this structure will need an executive body to manage the implementation programmes on a day to day basis, in particular:

- to provide policy, technical, and administrative support for the committees
- to establish ecosystem protection and repair activities
- to liaise with the irrigators on the management of surface and groundwater flows
- to work with water infrastructure developers to jointly develop resource consent applications and to develop a charging regime
- to broker new water consents and reviews of existing water consents.

The executive will be an active facilitator. It would provide comment and advice on the implementation programmes forwarded by the zone and regional committees. However, it will not be able to overturn them as long as they conform to the fundamental principles and the targets.

It is proposed that a semi-autonomous executive arm of Environment Canterbury will take on this executive role. With freedom to act within a commission agreed by the local authorities including Environment Canterbury, it will be guided by the Regional Water Management Committee to whom it will report regularly. For the remainder of this paper, Environment Canterbury will be referred to as the "Water Executive" when it is acting on behalf of the water governance structure (as distinct from carrying out the Regional Council's regulatory functions). See Annex L for more details.

Water Infrastructure and Services Entity

Some new water storage is essential to give effect to the Strategy because the reliability of supply it will bring will provide the incentives necessary to gain greater efficiencies from existing users as well as any new users. Any new water

storage proposals of any scale will therefore require private investor-involvement and will have to be "bankable". They will have to demonstrate a reasonable economic rate of return.

We have commissioned PriceWaterhouseCoopers to advise on the options for structuring a Water Infrastructure and Services Entity to take on the role of designing, building, financing and operating the larger elements of the regional water storage and distribution system. Once this work is complete there will be further stakeholder engagement and public consultation before decisions are reached on the precise form of the entity.

Subject to this further work, it is likely the water entity will have a range of public and private sector investors. The entity will be subject to constraints to ensure it operated in accordance with the implementation programmes and the fundamental principles. For example, the regional implementation programme will determine where the new infrastructure is to be built, and prescribe the rules governing allocation of water for environmental and productive purposes.

Irrigators already operating in Canterbury will, if they so choose, be able to merge with the water entity in return for an equity stake. Irrigators not wishing to merge with the water entity will be able to integrate their operations with the company through contractual arrangements.

A charging regime will be developed to allow the water entity to earn a reasonable return on its investment and to encourage efficient use of water, especially when it is in short supply in dry years. This charging regime will be incorporated into the regional implementation programme.

The water entity will have a public service obligation to supply water to maintain surface and groundwater flows to levels laid down in the implementation programmes. A levy will be paid to the Water Executive to fund ecosystem restoration programmes, and to meet a significant proportion of the operating costs of the Executive.

This model represents a form of public private partnership. As such there will be an element of risk-sharing between the public and private sectors. The skill in designing the detailed structure of the water entity will be in allocating risks to the parties that are best able to manage them. Placing too much risk with a party that is not able to manage it will result in a sub-optimal result from an economic efficiency perspective.

Managing the risks

The approach outlined above is not without risks. These include:

- there is potential for duplication between implementation programmes and Resource Management Act plans. In particular zonal programmes could cut across the investment of time and resources, science and community involvement in developing and progressing the Natural Resources Regional Plan
- there needs to be clarity about the extent to which engagement with the public on implementation programmes will substitute for formal public consultation processes and statutory review under the Resource Management Act
- there is a risk of a "plethora of plans" with programmes at zone level as well as regional level as well as Resource Management Act plans - the

- same issues may be debated in each zone committee, with potential implications for high administration and servicing costs.
- stakeholder organisations will have to work across all ten zones all of the time, and may not have the resources to do so effectively
- there may be a tendency for zonal parochial perspectives to dominate decisions.

Much of the detail of how to manage these risks has yet to be worked through. The solutions will include the following:

- National Environmental Standards and National Policy Statements will be "givens" – they will set the parameters within which the implementation programmes will be formulated
- implementation programmes will also have to be consistent with the policies, standard and requirements of the other Resource Management Act instruments, such as Canterbury Regional Policy Statement and regional plans including the Natural Resources Regional Plan
- the implementation programmes will aim to "smooth the passage" for the approval of Resource Management Act instruments by winning public support for a balanced strategic way forward, in contrast to the current reliance on adversarial processes
- one of the roles of the regional water management committee will be to guard against parochialism. The adoption of subsidiarity principle will involve a degree of delegation but not abdication by the region. In particular the zone implementation programmes will need to be consistent with regional programmes
- a key role of the Water Executive will be to aid regional integration across all the implementation programmes, avoid duplication of technical effort, and quickly identify any emerging inconsistencies with national and regional policies and standards.

Concerns about multiple management layers leading to inefficiency and added cost would be valid for the defined model if the "leviathan" style of governance was being proposed. However for a collaborative governance model, efficiency will be achieved by bringing decision making to the lowest possible level to include those who need to be involved in decision making.

Many of these risks will be considered and addressed in the progress papers that are contemplated over the next year and are outlined in Section 7.

Section 5 Issues to be covered in the implementation programmes

Overview

This section explains the issues that will need to be covered in the implementation programmes, and which agency will be responsible for taking the lead in implementing the various elements. In particular it explains how the Water Executive and the Water Infrastructure and Services Entity will work collaboratively with the sector to pro-actively drive the system towards meeting the targets set in the strategy.

Ecosystem protection and restoration

In recent years there has been an increase in understanding of the importance of maintaining healthy habitats and ecosystems to protect indigenous biodiversity. This has resulted in an increase in biodiversity initiatives at all levels. However, biodiversity in Canterbury continues to decline overall. Halting this decline will be very important to maintaining quality of life, preserving cultural heritage, and ensuring a sustainable future.

At the national scale, tools are available for prioritising ecosystem protection. Application of tools for prioritisation has identified many of Canterbury's main river catchments as priorities for biodiversity. At the regional scale, the main vehicle guiding action is the Canterbury Biodiversity Strategy aimed at protecting and maintaining the health of all significant habitats and ecosystems.

Improved environmental flows and water quality standards will be a key part of ecosystem protection but restoration activities will also contribute through:

- increasing programmes of pest and weed control,
- fencing streams and wetland areas, restoration and reinstatement
- riparian planting and/or management
- modifying and removing in-stream structures
- protection of freshwater fauna.

Annex I sets out the proposed approach in more detail. The Water Executive will take the lead in:

- monitoring the water entity to ensure water flows in surface and ground water systems are managed in accordance with the implementation programmes
- recommending release of water from storage to "at-risk" areas, once reasonable progress has been made with delivering the reconfiguration of consents set out in the implementation programmes
- establishing and overseeing ongoing ecosystem restoration activities.

It is envisaged the Water Executive will incur substantial costs in the early years for ecosystem protection and restoration projects when there will be limited scope to levy water charges. These costs will be met in the early stages by ratepayers, but in later years could be funded from the water levy once the water entity is generating revenue.

It is possible that some funding for ecosystem protection and restoration may be obtained, for instance through grants from other organisations and trusts. Where national legacy issues can be identified, funding may be forthcoming from central government, but the Mayoral Forum does not want to predicate the strategy on this type of central government funding.

Investment in new infrastructure

As a result of Stages 2 and 3 (of the Canterbury Strategic Water Study) and subsequent work, the following short-list of options for infrastructure development and other ways of delivering reliable water to the system has been developed. The key short-listed projects are:

- Use of Lake Coleridge for storage
- Efficiency improvements in mid Canterbury
- Groundwater storage in Central Plains
- Hurunui integrated option
- Lees Valley storage
- Lake Tekapo water for South Canterbury
- Extension of Hunter Downs to north.

The detailed hydrological modelling that has been done has demonstrated that it is likely a combination from the above will be able to meet community needs and provide substantially more water for productive purposes. The remaining issues to be resolved are set out in Annex J. It should be noted in particular that these projects have yet to receive detailed assessments for consistency with the fundamental principles and the targets, and this may rule them out or significantly reduce their benefits from a purely water-use perspective.

The implementation programmes will integrate infrastructure development with security and efficiency of energy supply, more efficient irrigation and land management practices, and improved river flows and groundwater recharge.

The water entity will be responsible for preparing resource consent applications for infrastructure development in accordance with the implementation programmes. The aim will be to reduce planning risk and ensure resource consent applications that comply with the implementation programmes need not revisit matters that have already been approved in the programmes.

Allocation and use of groundwater

Increasing numbers of wells are being sunk for irrigation purposes in the upper parts of the Canterbury catchments because of the unreliability of flows available from rivers. Unfortunately this groundwater abstraction is reducing the flow of water through the groundwater system down to the aquifers in the lowland areas (not to mention the energy costs of pumping deep water). This in turn is reducing flows into spring-fed streams in the lowland areas, and the problem is being further compounded by surface water abstraction in the lowland areas.

This uncoordinated granting of water consents is damaging the ecosystems of the surface rivers and streams, and water quality in the aquifers. Farmers in the lowland areas are also suffering unreliable water supplies in dry years.

Reconfiguration of water consents in conjunction with additional water from storage will be used to solve this problem. This will make it possible to use

stored water for irrigation purposes in the upper part of the catchment instead of groundwater. Aquifers in the upper parts of the catchment will be recharged, and so generate increased flows through the groundwater system down to the aquifers in the lowland areas. This in turn will recharge the aquifers in the lowland areas, allowing groundwater there to be used for irrigating land instead of surface water, and also restoring healthy flows in the lowland streams.

The net result will be much improved environmental flows in lowland streams, allowing water quality and ecosystems to be restored and protected. The groundwater system will also be recharged at a higher rate, diluting contaminants and allowing water quality in the aquifers to return to safe levels. In addition there will be improved reliability and availability of water for irrigation purposes in both upland and lowland areas.

The Water Executive will take the lead in brokering reconfiguration of consents in accordance with the implementation programmes. Financial incentives may be needed to secure agreement from consent holders to change the way they abstract water from the system and change the terms and conditions of their resource consents. These incentives could be funded from a levy on water users.

Water allocation and charging regime

The previous sections have explained how consents for new water storage in the future will be conditional upon compliance with implementation programmes that specify environmentally sustainable flow regimes and land management practices tailored to local circumstances and needs. This should provide a broad planning framework within which participants will be able to manage risks and uncertainties.

In addition to this a charging mechanism for water will also be needed to remunerate the investment in new infrastructure and enable supply and demand to be managed in an efficient and effective manner. Failure to deal with this issue would result in wasteful investment in infrastructure needed to meet inelastic demand, or a regulatory regime to ration the supply of water in dry years. The former would make the strategy impossible to finance on a commercial basis; the latter would result in inefficient allocation decisions.

The Water Executive in conjunction with the water entity will be required to develop a charging regime to address this issue. This will be considered by the regional and zone committee for incorporation in the implementation programmes. It is likely the charging regime will include a range of options for water consent holders to choose from, including:

- fixed price contracts where users will pay a fixed water charge irrespective
 of the availability of water this will provide the Water Infrastructure and
 Services Entity with guaranteed revenue streams and enable users to
 make investments with the confidence that they have security of supply
- variable priced contracts where users will pay charges that vary with the availability of water – this will provide the Water Executive with a demand management tool for the purpose of balancing supply and demand.

A key issue to be resolved in the implementation programmes will be the charging regime to apply to existing consent holders. The charging regime will need to have regard to the value of existing water permits and recognise that hydro-electricity takes are non-consumptive. The charges must also recognise existing restoration activities that consent holders have implemented already.

However it would be unfair if the charges to existing consent holders did not take into account their "share" of the costs of environmental restoration and the benefits they will derive from new water storage, such as the reliability of supply in dry periods.

Land management practices

The potential for improvements to water quality by changing land management practices is being trialled and monitored in a number of catchments. For example, bacterial concentrations in the Pahau River have been reduced to a third of the levels measured 2005/6 by a 'resource care' programme which led to changes in irrigation and land practices by farmers in the catchment.

Diffuse discharges of nitrates are highly dependent on water and land management practices and land use. Bidwell et al demonstrated that managing nitrates in Canterbury's groundwater will require improvements on existing agricultural land, not just on newly developed land. There are also likely to be some locations where land-use with high leaching rates will be inconsistent with water quality standards.

Monitoring of Lincoln University dairy farms has shown that nitrate concentrations in leachate can be significantly reduced by good pasture, irrigation, fertiliser and stock management practices while maintaining above average production. High yielding cereal and potato crops can be grown with minimal nitrate leaching risk through the use of deep-soil N tests, efficient irrigation practices and appropriate crop rotations.

There are four key processes within the strategy aimed at addressing improvements in land management:

- defined catchment limits for nitrate and other contaminants consistent with water quality objectives
- primary sector initiatives around improved land management
- zone implementation programmes to address land-use working in collaboration with primary sector initiatives, including incentives, pilot studies, monitoring, improved understanding of feasibility and cost of options, and training
- linking land-use practice to access to reliable water from new and (in the medium term) improved existing infrastructure.

The Water Executive will be empowered to broker release of water for productive purposes from the new storage and distribution system to water management zones, subject to progress being made with delivering the land management practices set out in the implementation programmes. This will provide an incentive for water users in each zone to agree on appropriate land management practices for their areas and to start to take the practical steps needed to deliver them.

Water use efficiency

Efficiency improvements can occur at:

- individual property scale through improved day-to-day management, and management over the season to avoid overuse of water in the spring and autumn
- at scheme or delivery system scale such as increased use of piping and more flexibility in timing and volume of water delivery
- at catchment scale by more appropriate division/use of surface and groundwater resources.

Studies show there are substantial gains to be made in on-farm water efficiency – but it is recognised that there is usually a cost in doing so which farmers will naturally weigh against the benefits before changing.

There are already some incentives to improve efficiency and improvements have been, and continue to be made. For example:

- farmers changing from border dyke irrigation to spray irrigation due to production, labour and capital efficiency signals
- consent-holders improving the efficiency of groundwater takes, especially deep ones, due to the cost of electricity.

Addressing irrigation efficiency at property-scale also provides the opportunity to improve the design and management of farm irrigation systems, thus reducing the total amount of nutrient leaching into groundwater. Reduction of nitrate discharge by improving existing practices has the most effect on the availability of safe drinking water from shallow groundwater. Shallow groundwater also contributes to the quality of surface waters, particularly in the lowland areas.

There are further efficiency gains that can be made by addressing efficiency at property, scheme and catchment scale in an integrated way. Improving reliability of the supply enables more efficient on-farm practices and also is a powerful incentive to invest in improving current infrastructure.

Stage 4 of the Canterbury Strategy Water Study illustrated the potential gains from a combination of property, scheme and catchment efficiency measures for mid-Canterbury. The study found that if all efficiency gains were realised then the size of storage needed to provide reliable irrigation to the district was one-third of that needed if no efficiency gains were made.

The scenario modelled included removing some takes from the Ashburton River to restore some flow. Achieving these benefits will require an improvement in the scale and extent of efficiency than is currently occurring.

Because the costs of improving efficiency are generally much lower than the costs of building storage, there is a strong case for providing incentives to water users to find more efficient and productive ways of using allocated water. A key part of the Strategy is to improve the provision of the necessary signals to consent holders and infrastructure providers. The strategy will set the efficiency targets and the boundaries within which implementation programmes must aim to operate in the future. It should be noted the scope for making efficiency gains is not evenly distributed across the region.

There are three key processes within the strategy aimed at addressing water efficiency improvements:

- linking efficiency requirements to access reliable water from new and, in the medium term, improved existing infrastructure
- zone implementation programmes to address water-use efficiency using a combination of Resource Management Act consent options such as transfer of consent or change of conditions, small-scale infrastructure projects, improved reliability and irrigation industry initiatives and training. Each water management zone is likely to have a different set of opportunities to improve reliability and efficiency
- the Water Executive will work with consent holders to reallocate water that
 is being used inefficiently. A brokering system that would allow inefficient
 or unproductive use of water to be "bought out" and the water reallocated
 for environmental purposes, or for more efficient irrigation uses. This will
 mean environmental and economic objectives will be achieved while
 minimising the costs and environmental damage of new storage capacity
 in the region
- localised transfer of water between consent holders will continue to be possible, subject to safeguards to prevent unintended consequences for the environment or other users.

Implications for hydro-electricity generators

During engagement with stakeholders in October, concerns were raised about how the implementation programmes will affect uses of water for hydro-electricity generation purposes. Co-operation and participation from hydro-electricity generators will be critical to the success of this strategy. As with other consent holders, there is no intention to change consents for hydro-electricity generation without consent holder agreement.

There could be some positive opportunities to improve integration between the energy and irrigation sectors. The inception of water charges could facilitate new opportunities for electricity generators to supply water for irrigation purposes where this was commercially attractive for them to do so and consistent with the Government's energy policies.

Essentially the implementation programmes will constrain how the generators will supply water for irrigation purposes if they choose to do so. It is unlikely to affect the operation of existing consents for electricity generation unless there is agreement to do so from the consent holder.

Hydro-electricity takes will need to be treated differently to other takes. For example the water charging regime will need to recognise that, in general, hydro-electricity generation is a non-consumption use of water. It will also be important to recognise existing investment by consent holders in ecosystem protection, for example Meridian Energy's funding of Project River Recovery in the Upper Waitaki.

Auditing and enforcement

The current approach to compliance monitoring and enforcement involves inspecting properties to assess compliance with Resource Management Act consent conditions, and responding to complaints of adverse effects. This is followed by enforcement action in relation to identified non-compliance.

While consent conditions and their enforcement are powerful tools, there are some limitations:

- the focus is on the management of the effects that are explicitly associated with the consent conditions, rather than on land use practices
- conditions are good at setting limits but not at encouraging best practice there are no drivers for improved performance to achieve "better than compliance"
- the final decisions on contentious conditions are usually decided on an adversarial basis in the courts.

These are all problematic in relation to monitoring efficiency in the use of water, and the impact of diffuse discharges on water quality.

Mechanisms will be introduced to improve monitoring performance including:

- audited self-management programmes to encourage farmers and others to monitor and improve their own performance, to demonstrate their cumulative environmental effects are within acceptable environmental limits
- the operation of a performance rating system by Environment Canterbury to assess performance of property owners at below standard/above standard/excellent and publish the results
- reduced water charges for those rated "above standard" or "excellent" this would provide an incentive for "better than compliance" performance
 by abstractors.

Section 6 Legislative implications

Background

The feedback we received from stakeholders during October asked for greater clarity about the roles and responsibilities of the proposed water management committees in relation to the existing functions exercised by local government and others under the Resource Management Act and the Local Government Act.

It is not clear at this stage whether amendments to the Resource Management Act will be needed to give effect to this new regime. This is the subject of ongoing dialogue with the Government. Existing Resource Management Act mechanisms that could be used to give legal status to implementation programmes include national and regional policy statements, and regional plans.

Pending the resolution of these issues, the Government has given its support to the collaborative approach of the zone and regional committees concept. These will be established in early 2010 using Local Government Act powers, and the development of detailed implementation programmes will proceed in advance of decisions about the best way to give legal effect to the strategy.

The legal issues that will need to be addressed are discussed below.

Maori rights and interests

In acknowledgement of their Treaty partnership, central government has committed to work with Iwi leaders and advisers on a joint work programme on defining and resolving iwi rights and interests in New Zealand's freshwater resources. The work involves the exploration of co-management, allocation mechanisms and incorporation of tangata whenua perspectives in policy development. The final form of the legislation, committee roles and approval processes within this strategy is likely to be influenced by this central government work.

Empowering water management committees

The zone and regional water management committees will act as facilitators and contribute to plan and policy making. Their prime function of the committees will be to develop the zone and regional implementation programmes. They will not be regulators nor will they deal with individual resource consent applications – that role will continue to be carried out by Environment Canterbury as will the approval of regional plans under the Resource Management Act.

This clear differentiation of roles will enhance the ability of the water management committees to proactively influence the sector by resolving conflicts and negotiating compromises.

It is proposed that the zone and regional water management committees will be joint committees of the regional council and the relevant district councils. The committees will operate in accordance with Local Government Act^{14} powers and terms of reference drawn up by their parent councils. Decisions will be made on a consensus basis rather than by majority voting.

¹⁴ Local Government Act instruments set the funding and priority of regulation, incentives, investigations and other actions which in combination will support the strategy.

This should make for streamlined working of the committees and enable the first iteration of the draft implementation programmes to be developed and submitted for approval by the end of 2010.

To give effect to this approach, it is likely the Local Government Act will provide sufficient powers for the water management committees to:

- function effectively as committees of the relevant councils in accordance with Local Government Act procedures and terms of reference agreed by the relevant councils
- develop the implementation programmes in accordance with a set of collaborative principles
- review the implementation programmes every three years
- carry out consultation and submit the draft programmes for approval.

Legal status of implementation programmes

The Resource Management Act will continue to apply, with national, regional and district planning instruments, individual water consent applications, appropriate conditions, and compliance action remaining key features.

In particular existing national and regional Resource Management Act instruments will continue to play a vital role:

- at national level, the Minister for the Environment will continue to make national policy statements, national environmental standards and water conservation orders
- at regional level, the Regional Council will continue to make regional policy statements and regional plans – these are discussed in more detail in Annex K
- at district level the territorial authorities would continue to be able to make district plans.

These Resource Management Act instruments govern the management of water resources and set the environmental limits (environmental flows and levels and water quality standards), efficiency requirements, guide resource consent decisions, and provide for the review and transfer of existing water permits.

However, individual water allocation decisions will also need to be influenced by the implementation programmes. In particular applications for water consents conforming to the relevant implementation programme should be considered under a more enabling set of criteria than applications that do not. There should also be a presumption that further allocation will not be permitted in "at-risk" areas unless they conform to the implementation programmes.

The issue to be resolved therefore is how best to give the regional and zone implementation programmes appropriate legal weight in the Resource Management Act processes (plans and resource consents), so as to:

- ensure development is cumulatively constrained within the environmental limits set
- enable existing consents to be reviewed and aligned with the water use efficiency, configuration and land use requirements in the implementation programmes

- speed up plan and resource consent processes when a Resource Management Act plan or a resource consent is consistent with the programmes
- manage the consideration of new consent applications during the transition to the new system.

Summary of overall approach

Under the above approach the roles of the facilitator (the water management committees, supported by the Water Executive) and the regulator (Environment Canterbury) will be clearly differentiated. This will empower each to adopt processes and procedures best suited to its role.

There will be an integrated approach to managing water resources across the region that will provide for:

- congruence between allocation and use rules and the local issues to be managed
- opportunities for those affected by rules to participate in formulating them
- low cost, non adversarial ways of resolving conflicts.

Planning activities will be carried out in "nested" zone/regional/national levels where issues can be allocated to the most appropriate level for consideration while ensuring coherence between the levels.

Overall there will be an increase in pre-planning activity (informal processes) and a reduction in the need for hearings and other formal processes. This should produce better outcomes with less compliance costs.

Existing powers or new legislation will be used to ensure the implementation programmes are given appropriate legal status under the Local Government Act and the Resource Management Act, and effectively provide a link between the two Acts.

The key objective will be to provide long term planning stability. The implementation programmes will be social contracts in which all parties agree on a balanced way forward that will enable community and economic wellbeing to occur whilst safeguarding the ecosystems on which they depend. Once the programmes have been put in place stakeholders and investors must both be confident that all elements will be delivered in their entirety. Legal processes that follow in the wake of the adoption of the programmes should not be allowed to undermine this balanced, holistic approach to managing water resources in each zone and across the region as a whole.

Section 7 Implementation - Next Steps

This document provides the broad outline of the Canterbury Water Management Strategy's vision for the operation of water management for Canterbury. However there are number of important details still to be decided, notable the legal framework for the implementation programmes, the charging and funding regime, the boundaries of the water management zones, and the design of the water infrastructure and services entity.

These remaining issues will be resolved in implementation projects which will take each of the elements of the strategy through a design, development and implementation process. Stakeholders will be engaged throughout this process and the results will be written up in progress papers, which will be published on the website and notified through the e-newsletter.

A programme of development for each of the key areas of the project is outlined below to ensure there is a clear pathway forward. The initial deadlines for initiating the implementation of the programme are set out below. A longer term timetable will be developed to ensure that all elements of the strategy move forward in a timely manner.

Legal powers

The question of the legal mandate for the water management committees and their implementation programmes is outlined in Section 6. Further work is required to ensure adequate powers are available:

- to put in place Terms of Reference of the zone and regional committees under Local Government Act procedures
- to give appropriate legal status to the programmes under the Resource Management Act.

It is hoped discussions with the Government on these matters will be completed by February 2010.

Zone and Regional Committees

The powers and operations of the zone and regional committees has been outlined in this report. A "nested" system has been proposed.

The water management committees will be established in early 2010 using existing Local Government Act powers so that work can start immediately on the preparation of implementation programmes. Getting these committees underway is now a priority because they will provide the detailed activity programme that will achieve the objectives of the strategy.

There is further work required before these committees can be fully functional. This includes:

- finalising the boundaries of the zones in response to matters raised in submissions
- devising a method of selection of committee members
- finalising a Terms of Reference for each committee
- preparing a practice guide for the committees.

It is likely the timing of the start up of the committees will vary from zone to zone depending on the urgency of the problems facing particular zones and the capacity of the Water Executive to provide the initial start up support that will be needed. An orderly sequence for launching the committees will be developed with the district councils and other interests involved by the end of 2009.

Targets

The targets will form a key part of the brief to the zone and regional water management committees. They represent a firm commitment in practice to the parallel development concept which is fundamental to the success of the strategy.

Significant initial work has been done on the targets with interest groups of environmentalists and farmers/irrigators working independently and together. It is envisaged that these groups of stakeholders will continue the refinement process although it is now well advanced.

The further work required will include:

- joint meetings with irrigators/farmers and environmental interests
- peer reviewing of the targets by third party experts
- consideration of the targets by the regional committee once it is formed.

This further work and the finalisation of the targets will be completed by December 2009.

Economic assessment

The first draft of an economic study has been completed. This provides a modelling instrument for the comparison of various scenarios. The scenarios will emerge from the work of the zone and regional committees. As it evolves this instrument will be a vital ingredient in the assessment of the priority and feasibility of different development options.

The further work required for the economic instrument is as follows:

- refine the instrument and the dataset behind it by December 2009
- canvass the methodology of the economic instrument with government and particularly Treasury to assess its credibility with such agencies – by February 2010
- formulate scenarios that can be used for testing the instrument and informing the decision-making process by June 2010.

Endorsement by District Councils, Environment Canterbury and Te Runanga o Ngāi Tahu

An early requirement is to gain the endorsement of the Canterbury regional and district councils, and Te Rūnanga o Ngāi Tahu for the strategy. While there will remain some uncertainties, endorsement of the strategy is essential for it to proceed.

This will involve the following:

 formal presentations to each of the local authorities (including Environment Canterbury) and a request for their endorsement • formal presentations to Ngāi Tahu and a request for their endorsement.

It is hoped these discussions and endorsements will be completed by March 2010.

Implementation programmes

Once endorsement is gained from the councils and Te Rūnanga o Ngāi the next move in the transition would be the appointment of the zone and regional committees and getting them working on the development of the implementation programmes. The implementation programmes will integrate infrastructure development with security and efficiency of energy supply, more efficient irrigation and land management practices, and for improved river flows and groundwater recharge.

The following steps will be taken over the next 12 months:

- completion of Terms of Reference for the committees
- preparation of a practice guide for the committees (including a template for implementation programmes)
- nomination of membership
- formal appointment of committees
- orientation of new committees
- development of implementation programmes.

The implementation programmes are expected to be completed by the end of 2010. At that point formal applications for the necessary legal approvals under the Resource Management Act that will be associated with the programmes will be initiated.

Water Executive

The Water Executive will be crucial to the appointment, orientation and support of the implementation committees.

In particular, the Water Executive will develop a practice guide for the water management committees to provide for a consistent approach to implementing the strategy and to avoid duplication of effort.

More details about the role, structure and funding of the Water Executive are set out in Annex L. The Executive will be established by February 2010.

Resolution of national issues

There are a number of issues that will need direction from a national level - between Central government, Ngāi Tahu and the Canterbury regional and district councils as the zonal and regional water management committees develop the implementation programmes. These issues will include:

- the expression of the rights of Ngāi Tahu as protected by the Treaty of Waitangi, and the operation of a Treaty based relationship over Canterbury's water
- integrating the implementation programmes with water conservation orders and with national policy statements and national environmental standards

 other national strategic issues such as the balance in allocating water between hydro generation and irrigation.

It is likely these national level discussions will take place in the third quarter of 2010 prior to the draft implementation programmes being issued for public consultation.

"Immediate Steps" ecosystem protection and restoration programme

Trust and confidence in the strategy is important and vital to that is the introduction of an immediate steps programme. It will:

- assume that environmental protection and restoration is a key part of this strategy
- provide action-based activity on biodiversity protection and restoration that the regional and zone committees can address in the short-term.

More details about the Immediate Steps programme, costing options and funding sources are set out in Annex I.

Further actions required include:

- resolution of the final scale of the protection and restoration activity
- costing of the total programme
- identification of the source of funding for this activity both for an immediate and long term programme.

The Immediate Steps programme will be finalised by March 2010.

Supply-side arrangements

The recommendations in the strategy referring to governance and development on the supply-side cannot be implemented without the full participation of all parties – district councils, farmers, irrigation companies and even potential funders. To date, exploratory discussions have taken place to gauge support for the approach and a generally "interested' response has been forthcoming.

Pending responses from the district councils indicating interest in following through on this proposal, there is a need to develop a feasibility proposal and business plan/model around a Water Infrastructure and Services Entity. It is envisaged that this would take well into 2010 to be completed and consulted with all relevant parties.

In the event that there are early indications either of lack of interest or a high degree of difficulty in establishing an entity, then alternative feasibility work would be required on supply management and infrastructure development.

Further action will comprise:

- development of a funding model in consultation with stakeholders
- finalisation of a detailed proposal
- presentation to potential parties to such an entity.

It is envisaged that this will be consulted on with all relevant parties and completed by December 2010.

Implementation timetable

Table 3: Implementation timetable

	Quarter 4 2009	Quarter 1 2010	Quarter 2 2010	Quarter 3 2010	Quarter 4 2010
Targets	Finalise with all stakeholders Peer review			Review of targets by targets' advisory group	
Economic Assessment	Refinement of instrument	Ecosystem services study completed		Development of scenarios based on feedback from zones Inclusion in public consultation	
Councils	Implement the issues developed and presented to councils	Commitment from councils secured early Quarter 1			
Ngai Tahu	Presentation to Ngai Tahu				
Zone & Regional Committees	Terms of reference developed Practice guide developed Call for nominations	Committees appointed Committees orientated		Transition to Regional Water Management Committee from Steering Group	Committees deliver first draft implementation programme for public consultation Programmes
National Tripartite discussions				Tripartite discussions between Ministers, Ngāi Tahu and Canterbury regional and district councils	issued
Supply-side arrangements	Funding proposal completed by PwC Discussions with stakeholders Presentation to Councils	Working Party initiated	Working Party operates	First draft proposal Presentation to stakeholders	Public release of proposal for consultation
Legislation and authority	Proposals completed	Discussed and agreed with Government			Legislation completes its process
Environmental restoration and repair programmes	Costing of programme Funding schedule for programme	Finalisation of programme			

	Quarter 4 2009	Quarter 1 2010	Quarter 2 2010	Quarter 3 2010	Quarter 4 2010
Regional Policy Statement	Preparation and release of consultative draft water chapter Regional Policy Statement			Formal notification and call for submissions on Regional Policy Statement	
Regional plans	Decisions on how to progress, Conway, Hurunui 15, Waimakariri, Lake Ellesmere/ Waihora tributaries, Waihao/Wainono lagoon tributaries Further submissions called for on plan change to Waimakariri River regional plan Hearings on Kaikoura variation	Formal notification and call for submissions on Waipara and Waiau proposed Environmental Flow plans Waimakariri Plan change progresses	Formal notification and call for submissions on Pareora proposed Environmental Flow plan	Decision on proposed NRRP expected including groundwater zones, Ashburton, Avon/heathcote, Ashley and Motunau environmental flows Formal notification and call for submissions on Orari proposed Environmental Flow plan Work starts with community advisory groups for Banks Peninsula, Hinds and remaining Kaikoura streams Work starts on plan changes for Opihi and Waitaki ¹⁶ plans Work starts on Waimkariri tribuaties (lower plains)	

 $^{^{15}}$ Timing may be influenced by Water Conservation Order proceedings 16 Plan change to address changes to allocation table highlighted as necessary during consent process for lower Waitaki river.

Section 8 Monitoring implementation of the strategy

Implementing this strategy will be challenging, the solutions will be evolutionary, and there are some remaining areas of uncertainty which will be the subject of continuing work until they are resolved.

While the overall approach of the strategy will not change – including in particular the vision and fundamental principles – successful water management will be dynamic. Tactical decisions will be needed for instance around the extent to which new infrastructure is needed and the timing of its construction.

Monitoring progress against the strategy's targets will therefore be critical to ensuring that the strategy is able to adapt to changing circumstances and new information, while at the same time maintaining the confidence and trust of all the parties involved.

Accordingly the Mayoral Forum, in partnership with Ngāi Tahu, will formally review progress with implementing the strategy and delivering outcomes against the targets on an annual basis. The first review will be completed by the end of 2010.

Annexes

- A. Mayoral Forum and Steering Group members
- **B. Fundamental Principles**
- C. Background and current trends
- D. Consultation process to date
- E. Results of the sustainability appraisal
- F. List of submitters and summary of consultation
- G. Draft targets in detail
- H. Integrated management framework
- I. Biodiversity protection and restoration
 Appendix Summary of "Immediate Steps" restoration actions and planning initiatives
- J. Infrastructure options
- K. Regulatory backing to the strategy
- L. Role, structure and funding of the Water Executive

Annex A

Mayoral Forum and Steering Group members

Members of the Mayoral Forum	Steering Group members		
Mayor Bede O'Malley - Ashburton District Council	Bede O'Malley - Chair and Mayoral Forum representative		
Brian Lester - Ashburton District Council	Mike Jebson - Central government agencies		
Mayor Bob Parker - (Chair) Christchurch City Council	Brian Lester & Bryan Jenkins - Chief executive representatives		
Tony Marryatt - Christchurch City Council	Peter Townsend – Industry representative/regional economic		
Sir Kerry Burke - Environment Canterbury	David Perenara O'Connell – Te Runanga o Ngāi Tahu		
Dr Bryan Jenkins - Environment Canterbury	Murray Rodgers - Community/Water Rights Trust		
Mayor Garry Jackson - Hurunui District Council	Grant McFadden - Historical knowledge of water management in Canterbury		
Andrew Dalziel - Hurunui District Council	Angus McKay & Eugenie Sage - Environment Canterbury councillor representatives		
Mayor Kevin Heays - Kaikoura District Council	Graeme Sutton - Irrigation New Zealand		
Stuart Grant - Kaikoura District Council	Peter Scott – Opuha Water Supply Partnership and southern region representative		
Mayor John O'Neill - Mackenzie District Council	Martin Clements - Fish and Game New Zealand		
Glen Innes - Mackenzie District Council	Hugh Canard – Kayaking, recreation and tourism representative		
Mayor Kelvin Coe - Selwyn District Council	Alastair James – Chair, Canterbury District Health Board		
Paul Davey – Selwyn District Council	Edith Smith – Forest & Bird and conservation representative		
Mayor Janie Annear - Timaru District Council			
Warwick Isaacs - Timaru District Council	Officials' Group members		
Mayor John Coles - Waimate District Council	Murray Doak – Convenor, Ministry of Agriculture and Forestry		
Tony Alden – Waimate District Council	Ray Anderson, Selwyn District Council		
Mayor Ron Keating - Waimakariri District Council	Marcus Langman, Environment Canterbury		
Jim Palmer - Waimakariri District Council	Poma Palmer, Department of Conservation		
Mayor Alex Familton - Waitaki District Council	Helga Rigg, Hurunui District Council		
Michael Ross - Waitaki District Council	Ken Taylor, Environment Canterbury		
	Jackie Curtis, Environment Canterbury		
	Christina Robb, Environment Canterbury		
	Melanie Schauer, Environment Canterbury		
	Mary Sparrow, Waimakariri District Council		
	Adrienne Anderson, WaiGroup		
	Geoff Henley, Network PR		
	Simon Whiteley, Independent contractor		

Annex B

Fundamental Principles

Primary Principles

1. Sustainable management

 Water is a public resource which must be managed in accordance with sustainability principles and be consistent with the Resource Management and Local Government Acts.

2. Regional Approach

- The planning of natural water use is guided by the following:
 - o first order priority considerations: the environment, customary uses, community supplies and stock water
 - second order priority considerations: irrigation, renewable electricity generation, recreation, tourism and amenity
- A consistent regulatory approach to water is applied throughout the Canterbury region, recognising these principles
- Both surface and groundwater are given equal importance
- Further development of scientific knowledge of the region's water resources and the impacts of climate change are given priority
- The actual or potential cumulative effects the taking and using water can have on waterways are recognised and managed within defined standards
- A cautious approach is taken when information is uncertain, unreliable or inadequate
- The need for efficient use of water in existing and new infrastructure is recognised
- There is strong emphasis on the integration of water and land management including protection of indigenous biodiversity and enhancement of water quality
- Current and potential effects of land use intensification is an integral part of decision-making on water takes. This may mean amending regional and district plans.

3. Kaitiakitanga

 The exercise of kaitiakitanga by Ngāi Tahu applies to all water and lakes, rivers, hapua, waterways and wetlands, and shall be carried out in accordance with tikanga Maori.

Supporting Principles

4. Natural Character

The natural character (mauri¹⁷) of Canterbury's rivers, streams, lakes, groundwater and wetlands is preserved and enhanced:

- natural flow regimes of rivers are maintained and, where they have been adversely affected by takes, enhanced where possible
- the dynamic processes of Canterbury's braided rivers define their character and are protected
- environmental flow regimes are established for every waterway where abstraction occurs
- that restoration of natural character and biodiversity, is a priority for degraded waterways, particularly lowland streams and lowland catchments
- the interdependence of waterways and coastal ecosystems is recognised.

5. Indigenous Biodiversity

- Indigenous flora and fauna and their habitats in rivers, streams, lakes, groundwater and wetlands are protected and valued.
- The aims of the Canterbury Biodiversity Strategy are recognised and supported.

6. Access

 Public access to and along rivers, lakes, waterways and wetlands is maintained and, where appropriate, enhanced. Access may need to be limited in situations including where environmental risk, public safety, security of assets, cultural values, biodiversity and farm management require.

7. Quality Drinking Water

- All those living in Canterbury have access to high quality drinking water:
- The region's high quality aquifer-sourced drinking water is protected.
- Where Canterbury's drinking water is currently untreated and safe for drinking, it is maintained at that high standard.
- 8. Recreational and tourism opportunities
- Rivers, lakes, groundwater and wetlands provide opportunities for enjoyment, recreation and tourism:
- High quality water ensures contact recreation such as swimming, fishing, boating and other water sports are able to be enjoyed throughout Canterbury.
- Adequate environmental flows should ensure that recreational users and tourists can enjoy Canterbury rivers.

¹⁷ Mauri – the life force. In the environment, mauri is used to describe the intrinsic values of all resources and of the total ecosystem.

8. Recreational and amenity opportunities

- Rivers, lakes, groundwater and wetlands provide opportunities for enjoyment, recreation and tourism:
- High quality water ensures contact recreation such as swimming, fishing, boating and other water sports are able to be enjoyed throughout Canterbury.
- Adequate environmental flows should ensure that recreational users and tourists can enjoy Canterbury rivers.
- Eco-tourism opportunities are recognised and encouraged.

9. Community and Commercial Use

Water resources are used sustainably to enhance quality of life:

- where water is abstracted, it is used effectively and efficiently.
- land use, industry and business practices do not adversely impact on natural water quality.
- discharges to waterways are minimised and do not compromise quality.
- land use practices are monitored and best practice approaches are required.
- agricultural stock is excluded from all waterways in catchments where irrigated farming is practised and all lowland streams.
- where acclimatised wildlife in lowland streams cause contamination, they are appropriately managed.
- degraded waahi taonga are enhanced to restore tangata whenua cultural wellbeing

Background and current trends

Canterbury's water resources – flows

In Canterbury there are three main types of river (see Figure 1). Firstly, there are the alpine rivers with their upper reaches in the Southern Alps/Ka Tiritiri o te Moana, which are glacier-fed, snow-fed and alpine rain-fed. These have summer peak flows. Secondly, there are the foothill rivers with rain-fed catchments. These have winter peak flows. Thirdly, there are lowland streams that are predominantly spring-fed from groundwater.

Canterbury also has an extensive groundwater system, with aquifers ranging from just below the surface to 300 metres or more below the surface. These aquifers are recharged from rainfall infiltration with contributions from the alpine and foothill rivers and from other surface water. They eventually discharge into surface water such as lowland springs, wetlands, streams, lakes or directly into the sea.

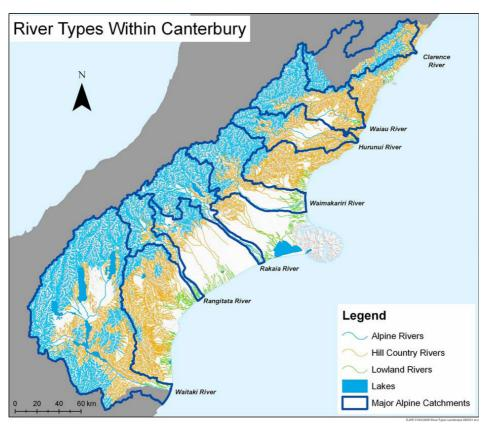


Figure 1: River types within Canterbury

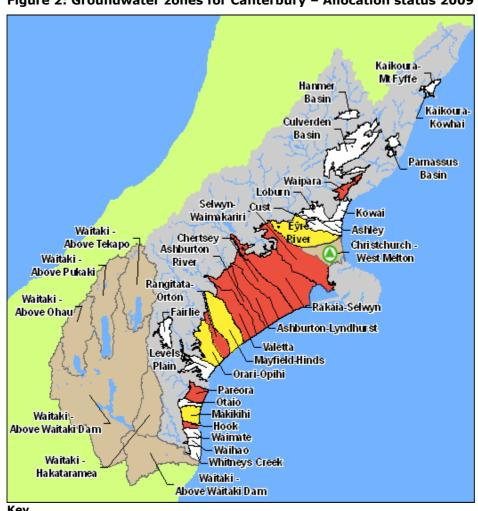
The seven alpine rivers (those named in Figure 1 above) contribute 88% of the flow and are much greater in volume than the foothill rivers. Lowland streams have even smaller flows. On a relative basis - as a proportion of low and average flows - there is more water abstracted from the foothill rivers and lowland streams that from the larger alpine rivers. Table 1 compares the mean flows in major rivers to the amount of water allocated. Takes for hydro-electricity are not included in this analysis.

Table 1: Mean flows in the major Canterbury rivers.

Alpine Rivers	Mean flow (m3/s)	Allocation as a % of mean annual low flow ¹⁸	Other major Rivers	Mean flow (m3/s)	Allocation as a % of mean flow
Waitaki	373	26%	Ashburton	15	173%
Rakaia	221	35%	Ashley	13	34%
Waimakariri	120	36%	Orari	11	67%
Waiau	116	45%	Opihi	5	172%
Rangitata	100	78%	Waihao	4	63%
Hurunui	72	47%	Pareora	4	97%
			Waipara	3	128%

Figure 2 shows the major groundwater zones in Canterbury. Most groundwater zones have an annual allocation limit set in the Proposed Natural Resources Regional Plan. Figure 2 compares the limit set in the plan to how much water has been allocated to consent holders on an annual basis 19.

Figure 2: Groundwater zones for Canterbury - Allocation status 2009



Key

Red: greater than 100% allocated on 2009 Yellow: greater than 80% allocated zones in 2009

White: less than 80% allocated in 2009

¹⁸ Canterbury Strategic Water Study Stage 1

¹⁹ If a resource consent does not specify an annual limit then the annual amount is estimated based on reasonable use for the activity

Water quality issues

Rivers, lakes and groundwater receive inputs of nutrients from fertilizers, grazing stock and sewage. Microbial inputs come from stock, sewage, urban stormwater, birdlife and industrial discharges. Toxic compounds, including metals, pesticides and hydrocarbons, come from residential and industrial stormwater, industrial discharges and some agricultural activities. Sedimentation, including that arising from channel modifications and stock access, is another source of contamination of water quality. Many of these enter water bodies at a known or single point and can be controlled as point-source pollution through resource consents. However, non-point, or diffuse contamination is the greatest challenge for water quality management in the region.

Current quality and trends in water quality are shown in Figures 3 to 8. Figure 3 describes the "trophic state" or degree of nutrient enrichment of lakes in Canterbury. Lakes described as microtrophic have very low concentrations of nutrients, while hypertrophic lakes have high concentrations. Generally, the more lakes are enriched, the greater the risks of adverse environmental impacts such as algal blooms or periodic fish kills, although the latter is a rare occurrence in Canterbury.

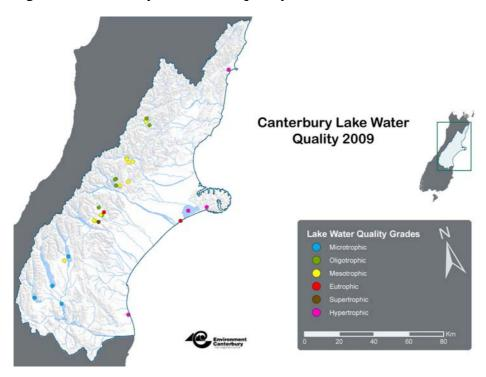


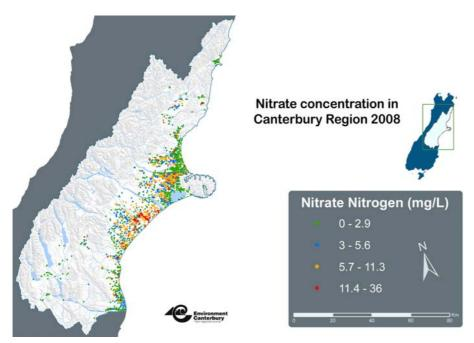
Figure 3: Canterbury Lake Water Quality 2009

Nitrate-nitrogen (referred to here as nitrate) is a contaminant of concern from both a public health and an aquatic ecosystems perspective. The New Zealand drinking water standards require concentrations to be below 11.3 mg/L. Figure 4 shows the results of sampling of groundwater in 2008, and the colours relate to measured concentrations relative to the drinking water standard. Concentrations much lower than 11.3 mg/L in surface waters can have significant impacts on stream health²⁰.

²⁰ For example the guideline value for the maintenance of aesthetic and recreational values is 0.034 mg/L, and for avoidance of chronic aquatic toxicity effects is 7.2 mg/L. A recent review (NIWA, 2009) has suggested that the latter value should be revised downwards to 1.7 to 3.6 mg/L.

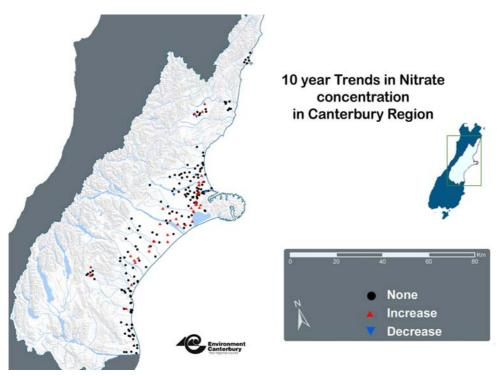
72





Environment Canterbury has analysed the nitrate concentrations in groundwater from around 200 wells throughout the region to see if changes have occurred over the last 10 years. Results are shown in Figure 5. Around 20% of wells tested show an increasing trend, 2 % decreasing.

Figure 5: 10 year Trends in nitrate concentrations in Canterbury region (1998-2008)



Occasional blooms of toxic algae have been recorded over many years in coastal lakes in Canterbury. More recently, similar issues have arisen in rivers, generally in late summer when flows are low and water temperatures warm. In flowing water these blooms have appeared as slimy growths on the stream bed of waterways in Canterbury, and in the coastal lakes as blooms of toxic phytoplankton (free-floating algae). Locations of toxic blooms in northern Canterbury since 2006 are shown in Figure 6.

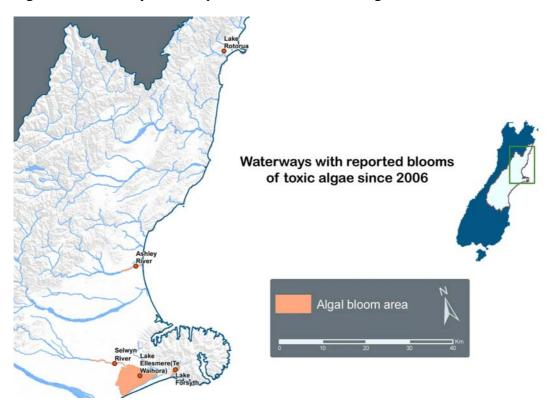


Figure 6: Waterways with reported blooms of toxic algae since 2006

Water quality is an important component of freshwater ecosystems but its quality is also critical for its human and stock uses. Figures 7 and 8 relate to drinking and recreational use of water, and the suitability of existing water quality for those uses. Both figures present the results of gradings, which are based on an assessment of the likely health risk to users, as well as the results of monitoring²¹.

²¹ Note that only a small proportion of the surface waters used for recreation have a grading. This is because monitoring is generally limited to sites that are either currently or previously popular for swimming. Because these are often close to settlements or in the lower reaches of rivers they do not necessarily reflect the quality of waters elsewhere in the region. For example, monitoring has shown that water quality in alpine areas is of very high quality for all types of contact recreation.

Figure 7: Drinking water status in Canterbury (Source: Environmental Science and Research (ESR)

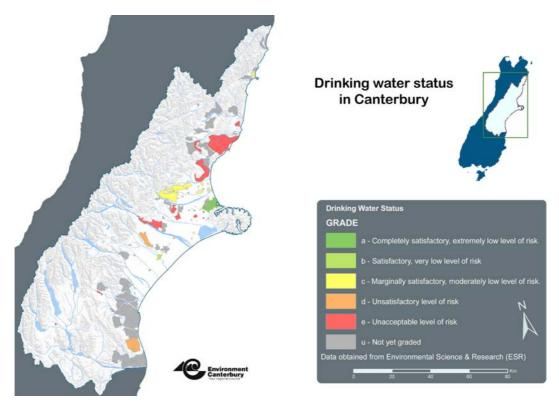
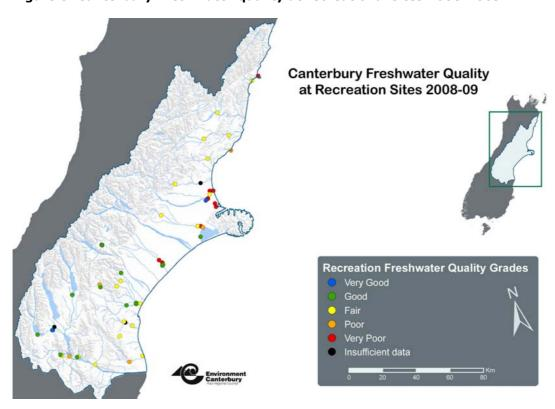


Figure 8: Canterbury Freshwater quality at recreational sites 2008-2009



Ecosystem Protection/Biodiversity

Canterbury's many different freshwater ecosystems, from small springs to large braided rivers, groundwater systems, lakes and wetlands, support a diverse range of both habitats and species. The native plants and animals and the landscapes and ecosystems that support them are recognised nationally and in some cases internationally. They also form a fundamental part of the cultural identity and heritage of Ngāi Tahu, of subsequent settlers, and of the Canterbury community today.

However, since Canterbury was settled, and its resources utilised for food production, there has been a significant decline in the indigenous biodiversity. This has occurred primarily in the parts of the region subject to the greatest concentration of human impact – generally those environments occurring below about 800m elevation. This includes a significant portion of the region, including the lowland plains, coastal areas, intermontane basins, hill country and foothills of the inland ranges. The loss of indigenous habitat in these areas has been extensive, and in some areas such as the plains, virtually complete (see Figure 9). A decline in freshwater biodiversity is illustrated by a comparison of Figure 10 and Figure 11 illustrating the distribution of Canterbury mudfish prior to 1991 and since 2005 (Data from Department of Conservation).

Figure 9 Extent of indigenous vegetation – Canterbury region (Source: Landcare Research)

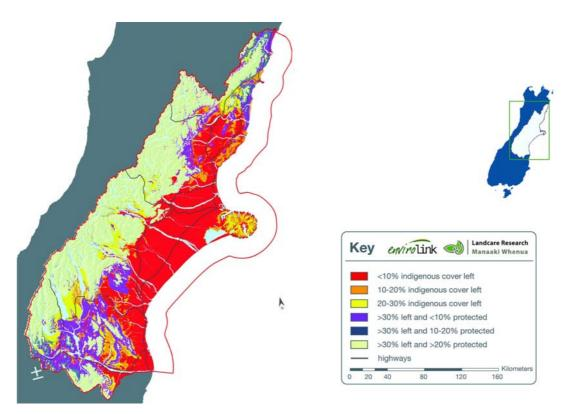


Figure 10: Distribution of Canterbury mudfish - pre 1991

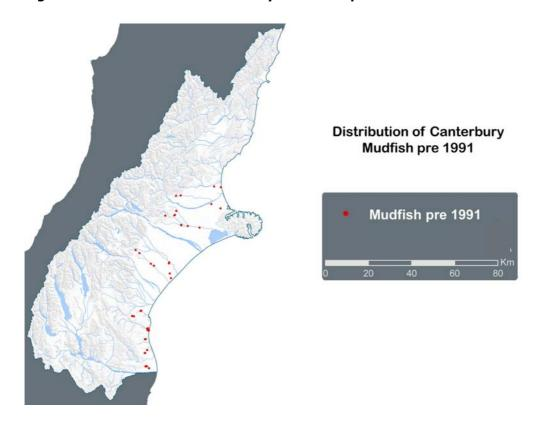
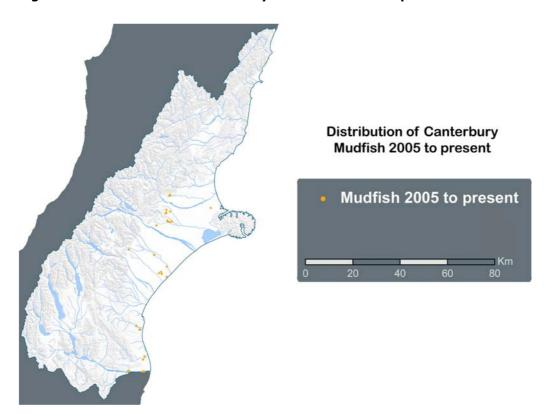


Figure 11: Distribution of Canterbury mudfish – 2005 to present



Braided rivers are a defining characteristic of Canterbury's biodiversity. Their beds, riparian wetland/springs, riparian margins and floodplains support many of the regions endangered and rare species – birds, plants, fish, lizards and insects. Loss of braided river biodiversity is illustrated in figures 12 and 13 (Data from Department of Conservation). Wrybill rely on these rivers systems for habitat, and their distribution has declined markedly over the last 100 years or so. Maintaining the braided characteristics of these rivers requires much more than control of water flows and water quality. The flow of sediment and river bed material is critical to the braided nature of these rivers, so making sure the bed and floodplains are reworked by floods at close to a natural frequency is important. Gravel management, weed control, land-use on the floodplains, river control works are also key influences on the state of braided rivers.

Figure 12: Distribution of Wrybill c1900

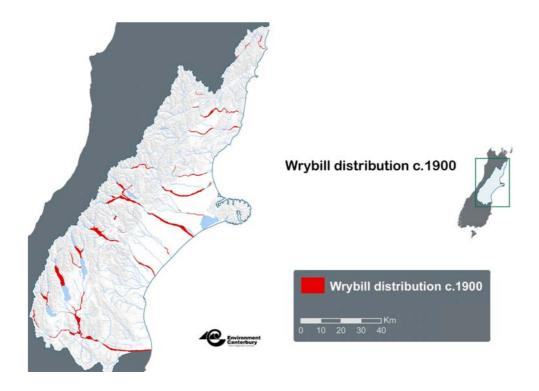
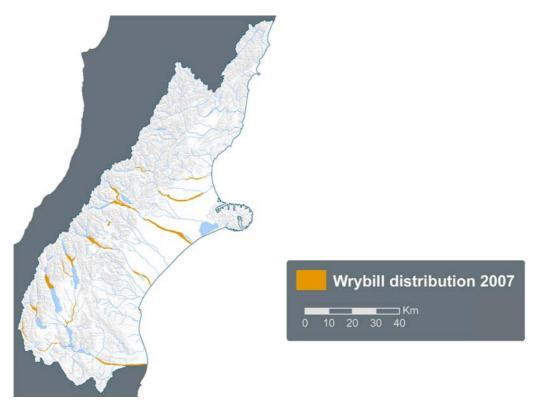


Figure 13: Distribution of Wrybill 2007



In lowland and coastal areas, remaining indigenous vegetation tends to occur in small, scattered fragments, waterways have been significantly modified, and less than 10% of the region's previously extensive wetlands remain. In parts of the hill and high country, where habitat loss has not been quite as extensive, accelerating land use change and intensification is threatening the important indigenous habitat that remains.

Figure 14: Lowland stream ecosystem health in Canterbury 1999/2000

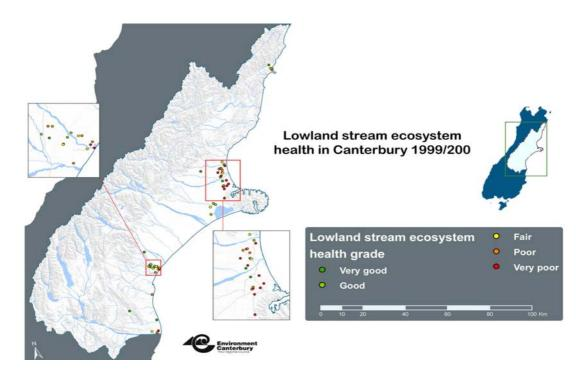


Figure 14 and 15 presents the results of two surveys of ecosystem health – one in 1999/2000 and one nine years later in 2008/9.

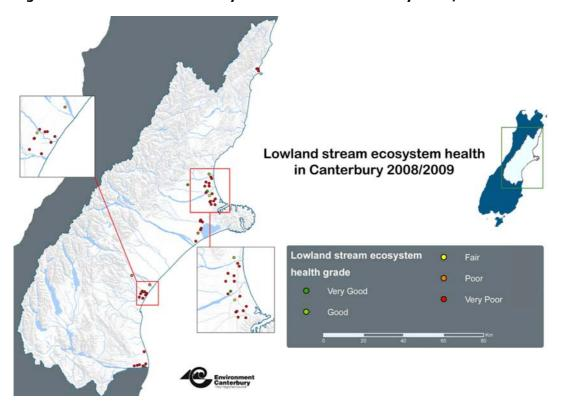


Figure 15: Lowland stream ecosystem health in Canterbury 2008/2009

Cultural values of waterways

In 2007, over 100 freshwater sites from over 20 catchments throughout the South Island, including 13 within the Canterbury region, were assessed using Ngāi Tahu's State of the Takiwā tool, to test and refine the method for wider application, and to develop a report on the health of freshwater resources of Te Waipounamu from a Ngāi Tahu perspective. Figure 16 shows the results and compares three other measures at each site – SHMAK (stream health monitoring assessment kit, Cultural health index and measures of *E. coli*).

From the assessments, the cultural health of freshwater in Te Waipounamu across selected sites was rated as moderate to poor. This was evidenced by 47% of sites being found to be of moderate health, with a further 35% being rated as poor and only 18% being rated as good. No sites were rated as very poor or very good. Major issues influencing this result include intensive catchment modification and land-use and the widespread loss of native riparian vegetation that can provide a buffer against land-use and habitat for valued species. Obvious point and non-point source pollution along with a lack of water quantity was also noted as issues across the majority of sites.

The study established that the greatest issue facing waterways in Te Waipounamu is the protection, restoration and enhancement of native riparian (river bank) vegetation to provide greater habitat for taonga bird and fish species as well as providing a buffer from intensive land-use. Greater awareness of the food gathering quality of waterways and the development of a national standard for freshwater food gathering is also important, as well as achieving a greater focus

on measuring and accounting for cumulative effects of non-point source pollution and water abstraction, particularly from agriculture

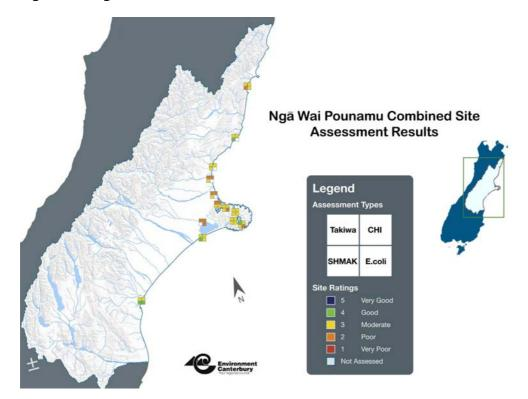


Figure 16: Ngā Wai Pounamu Combined Site Assessment Results.

Land-use intensification and water quality

A key concern for this strategy is managing those sources of pollution that arise from land use intensification and are difficult to pinpoint to an individual property or source location. Of particular concern are nitrate and bacterial contamination of ground and surface water. In 2008/9, 10% of wells monitored by Environment Canterbury had nitrate levels that exceed the New Zealand Drinking Water Standard. Nitrate is one of the contaminants for which a threshold is set in the New Zealand Drinking-Water Standards of 11.3 mg/L nitrate-nitrogen (referred to as nitrate). Nitrate concentrations in surface waters are also higher than acceptable concentrations based on criteria for toxicity to fish.

Land-use practice is changing and there are technologies available such as active nutrient management in arable farming and nitrogen inhibitors in fertilizers, that have potential to reduce nitrogen inputs to groundwater. At the same time, increased land area in intensive farming has the potential to increase nitrate inputs to groundwater. As part of developing this strategy, it was considered important to have a tool that enabled scenario modelling to gain a better understanding of the relationship of improved practice and greater land area in intensive uses. A 2009 report by Bidwell et. al. pulled together the best available information on nitrate discharges from rural land uses, and applied these to the Canterbury plains groundwater systems for both shallow and deep groundwater. The model will be continually refined and tested with industry experts.

The amount of nitrogen a land use produces is dependent on a suite of factors – soils, climate, crop characteristics – and most importantly on the day-to-day management of irrigation, stock and nutrients. The numbers used in the model account for different soils, stocking rates and climate and assume a "normal

practice" for irrigation and nutrient management. For example, measurements of nitrate concentrate from arable crops range from 2 to 24mg/litre and measurements for dairy range from 2 to 12mg/litre. Using these "normal practice" numbers, the anticipated concentrations of nitrate in shallow groundwater are shown in Figure 17 below. Orange and red results indicates a water quality close to or exceeding the New Zealand Drinking-Water Standards.

For the area between the Waimakariri and Rakaia rivers, the model can simulate the effect of land-use on deeper groundwater. For this part of the study the AquiferSim model was used, alongside a regional groundwater model. AquiferSim was developed as part of a joint six year programme by five Crown research institutes and industry groups. Groundwater quality generally improves with depths below the groundwater surface because of mixing with high quality groundwater from river recharge from the major alpine rivers. In the equivalent scenario for deep groundwater to that shown for shallow groundwater in Figure 17 below, the highest concentration at depths below 100 metres is 8 mg/L, and much of the area has concentrations below 4mg/L.

Figure 17: Shallow groundwater nitrate concentration. Steady state conditions with existing land use. Model prediction of nitrate concentration in shallow groundwater for Canterbury Plains under existing land uses and management (Source: Bidwell, et. al. Lincoln Ventures et al, 2009)

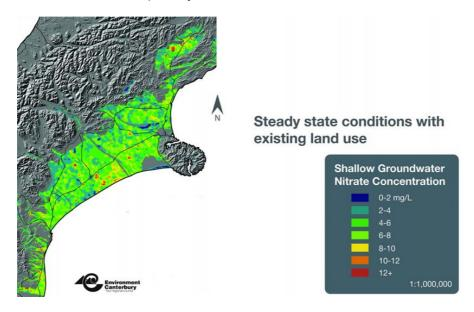


Figure 18 indicates the predicted nitrate concentration if all potentially irrigable land is irrigated using the same land-use practice as in Figure 17.

Figure 19 and 20 are the same as Figure 18 but assume a 20% and 40% reduction respectively in nitrate inputs.

This set of figures illustrates that increased irrigated area in Canterbury can be accommodated within water quality standards and guidelines if accompanied by improved land-use practice across all land uses.

Figure 18: Shallow groundwater nitrate concentrations – all potentially irrigable land irrigated, current leaching rates

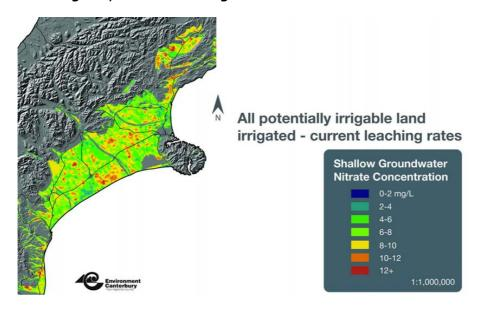


Figure 19: Shallow groundwater nitrate concentrations – all potentially irrigable land irrigated, 20% reduction in leaching rates for all land uses.

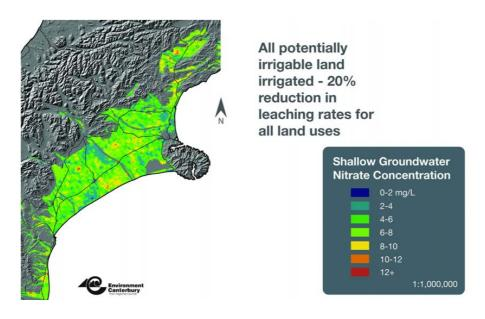
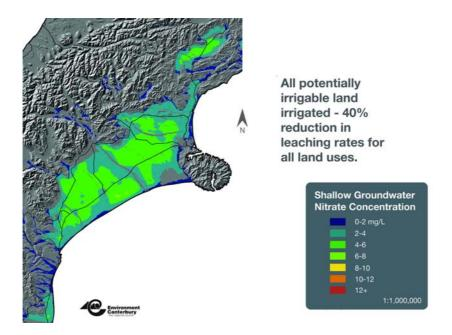


Figure 20: Shallow groundwater nitrate concentrations – all potentially irrigable land irrigated, 40% reduction in leaching rates for all land uses.



Figures 17 to 20 illustrate a clear trade off between intensification of land-use and the management of nutrients on all land. The groundwater systems have a limit on how much nitrogen (or other contaminants) can go into them before drinking water standards and surface water quality is exceeded. If there are to be substantial increases in land-uses associated with nitrogen leaching, then there has to be a decrease in nutrient leaching from existing land.

Water use efficiency

As water availability is coming under pressure, it is important to consider the efficiency of water use at least from a demand management perspective. Improvements in the efficiency of water use would enable existing water allocations to be used to restore river flows and groundwater recharge, reducing the extent to which investment is needed in water storage facilities, with their inherent environmental and social impacts and high capital costs.

Efficiency improvements can happen at the individual property scale through improved day-to-day management, and management over the season to avoid overuse of water in the spring and autumn. However, improvements to delivery systems and more appropriate division/use of surface and groundwater resources can also have potential to deliver significant efficiency gains.

In town or city supplies there is potential to reduce consumption. Christchurch has a relatively high per capita consumption of water, which can be addressed through supply-side management (such as leaking control) or demand-side management (such as incentives for water-efficient devices)²². Stock water systems are another area where there is potential for efficiency improvements, particularly when the design of these delivery systems is incorporated into irrigation infrastructure.

_

²² Christchurch City Council Water Supply Strategy 2009

The following example indicates considerable potential to improve the efficiency of irrigated water use:

• Piping of a delivery race within the Rangitata Diversion Race in 2009 allowed a 15% decrease in water use and an increase in irrigated area. Farmers on the new pipe were also delivered water at pressure preventing the need to pump and lowering energy costs.

The most detailed study of the potential for efficiency improvements has been done for Mid-Canterbury. Stage 4 of the Canterbury Strategic Water Study illustrated the potential gains from a combination of property, scheme and catchment efficiency measures for mid- Canterbury. The study found that if all efficiency gains were realised then the size of storage needed to provide reliable irrigation to the district is one-third of that needed if no efficiency gains were made. The scenario modelled included removing some takes from the Ashburton River to restore some flow. Achieving these benefits will require a far more substantial improvement in the scale and extent of efficiency than is currently occurring.

Annex D

Consultation process to date

The Canterbury Strategic Water Study and its Stage 4 programme the Canterbury Water Management Strategy (CWMS), have been subject to active stakeholder and public consultation. In particular, the Stage 4 work involved two major consultation programmes and the draft strategy contained in this document has been prepared for public discussion and debate. Details of the consultation can be found on the web site: www.canterburywater.co.nz.

Schedule of consultation to date:

2006 – Stage 3 multi-stakeholder consultation. This raised a wide range of stakeholder concerns about water and land management and led directly to the Stage 4 CWMS.

Result: The preparation of the Canterbury Water Management Strategy

2008 – multi-stakeholder consultation on the uses and benefits of water. This involved over 300 stakeholders with meetings across the region and on specific topics.

Result: Preparation of the fundamental principles which underpin the Canterbury Water Management Strategy

2009 – multi-stakeholder and public consultation on the options for water management

Result: The first draft of the Canterbury Water Management Strategy

2009 – multi-stakeholder discussion on the Targets. Interest groups from environmental, conservation, recreation, farming and irrigation backgrounds have participated. This work is not yet complete but it is anticipated it will be ready for the publication of the final strategy in October 2009.

Result: A draft outline of targets which is soon to be published for public review

2009 – public and stakeholder discussion of the Canterbury Water Management Strategy – public discussion of this document and engagement with stakeholders prior to finalisation of the strategy in October.

Result: The Canterbury Water Management Strategy Framework Document – this document

Annex E

Results of sustainability appraisal

Purpose of appraisal

The purpose of the sustainability appraisal was to assist the Steering Group and its officials to compare the sustainability implications and dimensions of the four strategic options, and to identify a single option or combination of options that best fit a sustainable development objective. The work reflects the Local Government Act 2002 requirement for local authorities to take a sustainable development approach to its decision making.

A workshop was held to allow intensive examination of the resources relevant to the strategy and to specifically assess the four strategic options. These are described as follows:

- A. Continuing to improve the current approach
- B. Advance environmental protection before developing significant infrastructure
- C. Reconfigure consents and infrastructure for protection and repair of the environment, improved reliability of supply and for development
- D. Advance infrastructure with strong requirements for environmental repair and protection.

After two days the participants had compared and discussed these options using the sustainability appraisal framework; had discussed at length the attributes of the options for the Canterbury region and for sub-regions; and had identified further work required to inform the strategy.

Definitions

Sustainable development is a process of positive socio-economic and biophysical change or wealth (capital) creation that meets the needs of all people and can be continued indefinitely into the future without undermining the natural systems upon which it depends, or foreclosing the range of opportunities available to future generations. This process is one of continuous adaptation to evolving economic, environmental and social realities. In terms of political decision-making, it involves planning or muddling toward a transition in the state of systems that are always in flux.

Sustainability is a quality or condition of a course or process of development that can be continued indefinitely along the lines described above. It cannot be objectively defined or measured; only analysed subjectively against some set of normative values or accepted principles of sustainable development. In a policy context, determinations of the sustainability of development proposals will be highly approximate, e.g. framed as progress toward (or away) from pre-specified aims or criteria.

Appraisal is the process or act of evaluating the worth, significance or status of a work, action or, in this instance, the sustainability of a broad course of development activity. This term is often used interchangeably with 'assessment' to describe a broad field of professional analysis of the impacts and issues of development. In this paper, appraisal refers to the generic approach, and assessment connotes a formal procedure or methodology that is applied ex ante to proposed policies, plans or projects.

Sustainability appraisal workshop

The workshop comprised a series of linked activities or stages involving all the participants:

- selecting a level of sustainability with reference to trade off decisions between stocks of capital assets
- compiling, annotating and prioritising the capital assets involved in the management of water resources in Canterbury
- preparing space-time analyses to record sub-regional and short-term (intra-generational) and long-term (intergenerational) impacts
- reviewing and revising a set of evaluation criteria
- agreeing and recording safe minima and desirable objectives. The safe minima are 'bottom lines', beneath which activities would be considered unsustainable considering options on a sub-regional basis for the best overall outcome.

Levels of sustainability

The stage introduced definitions and concepts of 'sustainability', the notion of "pillars" aligned with the four well-beings of the Local Government Act, the principles of inter- and intra-generational equity and the analytical approaches to be used for appraisal.

The first step was to select a level of sustainability, recognising that while there will be a mix of capital assets to be maintained for current and future generations and trade-offs might be made between them, stocks of some assets (particularly natural assets) need to be maintained at safe minimum levels. A relatively conservative source was chosen for the definitions of sustainability: the World Bank (2005). Definitions are as follows:

- Weak sustainability involves maintaining total capital without regard to
 its composition and allows natural capital to be freely converted into
 economic capital and output (governed only by existing environmental
 policies, regulations and guidelines)
- Moderate sustainability requires that attention is also given to the mix
 of capital stocks with natural capital considered substitutable only up to
 certain critical limits or thresholds (which are not yet known but can be
 formulated using the precautionary principle)
- Strong sustainability means maintaining natural capital more or less at current levels (no net loss) so that losses and damages from development must be replaced or offset in kind (which represent a stringent interpretation of the precautionary and polluter-pays principles).

Participants, in pairs or small groups, discussed levels of sustainability (weak, moderate, high) that could be used to evaluate each scenario. Most participants thought that at least a moderate level of sustainability was appropriate.

Capital assets

This stage introduced the group to capital assets, capital theory, and empirical relationships between GNP/capita and life expectancy, and wellbeing. As noted above, depending on the status of the capital stocks and the level of sustainability sought, it is necessary to have a minimum stock level of particular capitals.

Groups were given provisional lists of capital assets, organised under economic, environmental, social and cultural pillars of sustainability. The provisional list of assets prepared for the participants to review is set out in Table 1.

Table 1: Provisional 'asset' list for water management in Canterbury

Social (human and social)			onomic (produced and financial)						
•	trust in institutions / processes	schools, community halls, etc							
•	sense of community / place	•	roads, bridges						
•	whanaungatanga	•	dams and impoundments						
•	informal communication networks	•	electricity generation plant & lines						
•	local knowledge	•	irrigation infrastructure						
•	physical health of people	•	water treatment & distribution						
•	mental health of people		infrastructure						
•	skills in communities	•	farms (+ stock & machinery)						
•	manaakitanga (sharing and caring for each other)	• irrigated							
•	arable farming knowledge / skill	•	irrigatable						
•	dry stock farming knowledge / skill	•	public finance						
•	dairy farming knowledge / skill	•	private finance						
•	communal decision-making	•	Ngāi Tahu finance						
		•	river based tourism business						
Env	Environmental (natural)		tural						
•	air	•	regional identity						
•	ground water free from contaminants	•	tastes (music, art, food, dress)						
•	surface water (at ecosystem sustaining flows)	•	whakapapa						
•	Mauri (natural state of being)	•	sense of belonging						
•	reserve land (DoC estate)	•	attitudes and dispositions						
•	native bush in sustainable state	•	customary rights						
•	native birds in sustainable populations	•	sense of time						
•	native bird habitat	•	culture and traditions						
•	native fish in sustainable habitat	•	ahi kaa						
•	introduced fish	•	language and linguistics/te reo						
•	coastal sediment budget	tikanga and kawa							
•	whenua	•	mana and rangatiratanga						
•	soils	monuments and significant historic sites							

Each group was allocated the list of capital associated with one pillar and asked to add to and amend the list as necessary. They were also asked to identify any assets that were important for inter- and/or intra-generational equity. Each group rotated, to review and amend the capital asset lists prepared by the others. Finally, individual participants were asked to choose the six most important assets under each pillar. The tables of assets that were generated – with ranking of important assets and labelling of those important for consideration of interand intra-generational equity – provided the foundation for subsequent assembly of evaluation criteria. These were used in the final stage of the workshop, when regional characteristics were assembled.

Space and time dimensions

This stage built on the inter-generational and intra-generational equity work of the previous stage and sought participants' understandings of impacts of the scenarios in different time and space fields. Sub-regional particularities were looked for as well. The participants, in small groups, were asked to identify and discuss the space and time dimensions of each option and record it in a grid similar to Table 2 below.

Table 2: Space and Time matrix

SCENARIO	Economic	Environmental	Social	Cultural
Sub-regionally & short-term				
Regionally & long-term				
Later, to safeguard future generations				

A matrix was completed for each scenario. Each group reviewed the work of the others. While there was some material that was conflicting in part, there were no significant areas of disagreement.

Review of evaluation criteria

This stage comprised the review of evaluation criteria and their five scale descriptors for later use in assessing the relative merits of the four scenarios. The criteria and scale descriptors were prepared in advance by members of the Canterbury Water Management Strategy Officials Group assisted by selected specialist experts in social, economic and environmental matters

The activity in this segment comprised two steps and was undertaken by small groups. First, the groups were asked to review the criteria. This involved amending criteria generated by the expert group and generating new criteria (and scale descriptors) with reference to the capital assets.

Second, groups had to set top- and bottom-lines, which involved discussion to identify from the five stage scale descriptors the base minima and objectives for each criteria. The base minima were the levels of asset loss/resource status that the groups believed should not be breached. The objectives being the asset or resource status that either could be reasonably achieved or should be strived for to ensure the asset remained viable.

Identify top and bottom lines

Once the evaluation criteria had been amended, each group was asked to work through the list and identify the points on the five-point scale that would be safe

base minima position (quadruple bottom line/QBL) and desirable objective position (quadruple top-line/QTL). These top and bottom lines were agreed by the participants (with compromise in some instances) as being the sustainable scale limits for each criterion for this sustainability appraisal.

Scoring options

In this stage the scenario options were scored using the amended evaluation criteria. Individual groups were tasked with scoring one of the four scenarios using the amended evaluation criteria following the -2 to +2 five-point scale. Compromises were made to achieve a consensus.

The scoring in Table 3 illustrates the sustainability profile of each option in relation to the bottom line and the top line. Note the scoring activity here related to the options for Canterbury as a whole.

Scores were not assigned by some groups or for some criteria for a variety of reasons.

Table 3: All criteria developed

		Strategy	QBL	QTL	А	В	С	D
1	Culture	Opportunity for Kaitiakitanga	1	2	0	1	1	0.5
2		Opportunity for Rangatiratanga	1	2	0	1	1	0.5
3		Sense of experience	1	2	-1	1	1	0
4	Economic	Employment impacts	0	1.5	-1	0	1	1.5
5		Household Income	0.5	2	0	0	1	1.5
6		Balance total financial benefits to financial costs	0	1.5	-1	-0.5	1	1.5
7		Regional value added	0	2	-1	n/s	2	1.5
8	Environmental	Aquatic and Riparian Biodiversity	1	2	-1.5	1.5	1	-0.5
9		Aquatic and Riparian Ecosystems	1	2	-1.5	1.5	1	-0.5
10		Terrestrial Biodiversity	0	2	-1	2	1	0.5
11		Water Quality for ecosystem health	1	2.5	-0.5	1.5	1	0.5
12		Water Quality for human health	1	2.5	-0.5	1.5	1	0.5
13		water quality for recreation	1	2.5	-0.5	1	1	0
14	Processes	Equity of water allocation – access	0	2	-2	0	2	0.5
15		Equity of water allocation – costs	0.5	2	0	0	2	0.5
16		Feasibility – policies	-1	2	-0.5	1	2	-1
17		Feasibility – public funds	-1	n/s	0	-1.5	-1	-1.5
18		Resilience – adaptability	0.5	2	-1	1	2	1
19		Resilience – regulation	1	2	-1	n/s	2	n/s

Table 3 Continued: All criteria developed

20	Social	Community cohesion – regional	-0.5	1.5	-0.5	n/s	2	n/s
21		Community cohesion - rural community	0	1.5	-1.5	n/s	1	n/s
22		Landscapes	0	1.5	-0.5	1	1	-0.5
23		Recreation	1	2	-0.5	1	1	0.5
24		Trust & legitimacy institutions	0	2	-1	n/s	1	n/s
25		Trust & legitimacy processes	0	2	-1	1	2	0
26		Knowledge	n/s	n/s	0	1	1	1

While the workshop format did not allow sufficient time for work on option evaluation in relation to the top lines, it is clear that the participants believed were a more desirable level to maintain capital assets were not met by any of the scenarios and were approached by only Scenario C.

The results are summarised in figures 1-7.

Figure 1 - Current situation measured against Sustainability Criteria

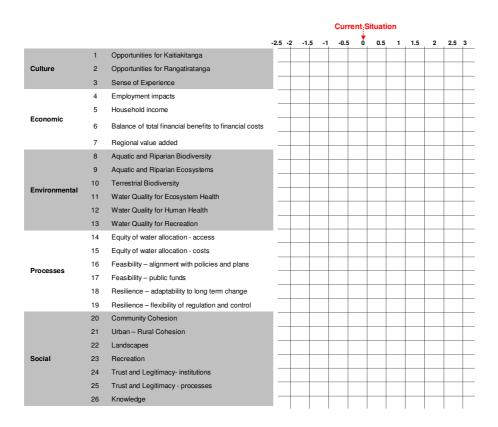


Figure 2 – Quadruple Bottom and Top Lines measured against Sustainability Criteria




Figure 3: Scoring of Option A

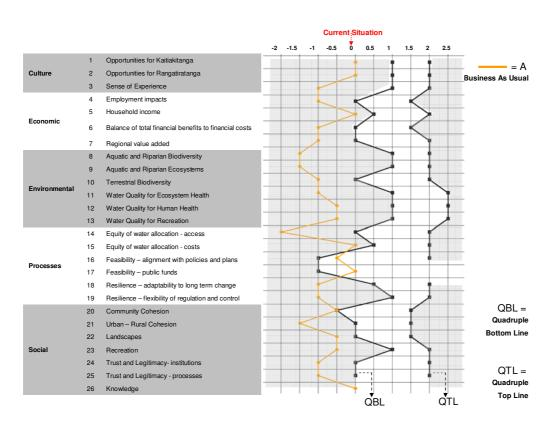


Figure 4: Scoring of Option B

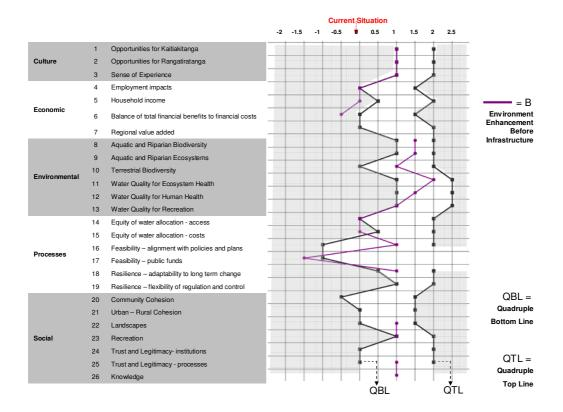


Figure 5: Scoring of Option C

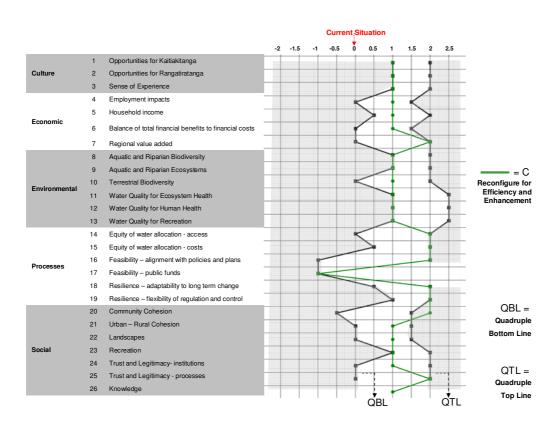


Figure 6: Scoring of Option D

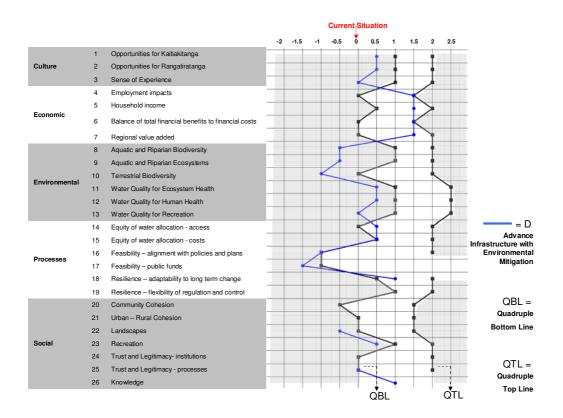
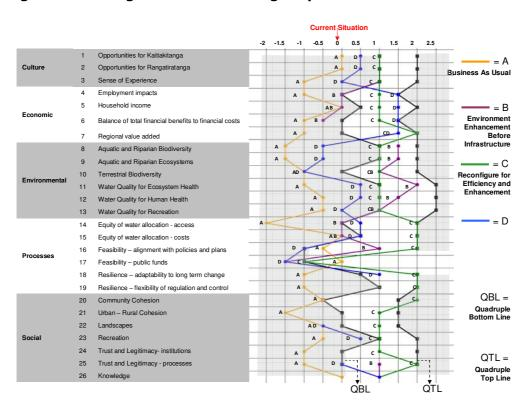


Figure 7: Scoring for all four Strategic Options



Sub-region options

Sub-groups were formed and allocated the task to consider options with reference to sub-regions in Canterbury. Each group was asked to list the sub-region's assets and characteristics and to think of opportunities for the area before considering which option, or mix of options would be most suitable ('best fit') for the sub-regions. In this section we present a summary of the discussion.

The sub-regions were demarcated as follows for this work:

- north of the Waimakariri River is North Canterbury
- south of the Rangitata River and including the Waitaki River catchment is South Canterbury.
- between these two lies Mid Canterbury.

Overall, these discussions highlighted that:

- there is presently competition for and conflict around water resources allocation and management; that any water management strategy may involve a combination of Options B, C and D to address the specific attributes of the sub-region
- it is essential to build trust among stakeholders.

North Canterbury

The group agreed that:

- there are fewer opportunities for large scale development that is characteristic of Scenario D.
- there is a need to consider the possible contribution of Lees Valley for water storage
- there is general consensus that conflict is likely with development of water storage on the Hurunui South Branch.

The group concluded that preferred strategy for water management in North Canterbury would be a combination of Option B with smaller scale developments under Option D. Smaller means that that the scale of individual developments is small, not that the overall level of development is small.

Central-mid Canterbury

The group stated that any strategy would be based on the fundamental and supporting principles. In addition, the group observed that any strategy needed to actively build and demonstrate trust to the public to avoid confusion and suspicion by different stakeholders. They gave an example of building trust involving Te Waihora buying out farmlands to reinstate wetlands and contribute to healthy environmental flows. The group proposed that various initiatives need to be developed to address different aspects of water management.

The group concluded that the preferred strategy for water management in Central/Mid-Canterbury would be a combination of Options B, C and D. Specifically, strategies may support targeted initiatives in line with Option B, long-term term reconfiguration under Option C, with initial development of small-scale infrastructure under Option D, possibly leading to bigger scale infrastructure in the longer-term.

South Canterbury

The group noted that there was need to address environment concerns and build trust under Option B. They also noted that there are limited opportunities for intensification of land use in the Mackenzie at present, due to limited access to water. They observed that there is likely to be conflict due to the high natural values of dry land and grassland.

Their preferred strategy for water management in South Canterbury would be first, Option B to address environmental concerns; second, Option C to reconfigure the balance of water allocation; and third, Option D.

Acknowledgements

This Annex is précis of a report prepared by Landcare Research for Canterbury Water Management Steering Group²³. The authors of the report were Shona Russell and Martin Ward.

The workshop was run by Martin Ward (Environmental Advisor), Barry Sadler (Consultant), Mary Richardson (Consultant) and Shona Russell (Landcare Research).

²³ Landcare Research Contract Report: LC0809/XXX

Annex F

List of submitters and summary of consultation

While it is traditional practice to publish the list of submitters in a strategy document such as this, in the interests of controlling the size of this document the Steering Group has decided to follow common modern practice and use electronic publication.

Accordingly, full lists of submitters to the Canterbury Water Management Strategy are on the web site together with summaries of the analysis of the various consultation activities.

The key issues raised by stakeholders in response to the draft strategy published in September 2009 are summarised in Table 1 below, along with the Steering Group's comments. Many of the issues will be the subject of ongoing engagement with stakeholders over the next few months. This is discussed in more detail in Section 7.

Table 1: Issues raised by stakeholders in September 2009

De	cision points raised in submissions	Steering Group's response
Go	Should more detail be included in the strategy on the role, purpose, and processes for establishment and appointment, and the decision making powers of the zone committees? How do you avoid complexity and duplication of functions between committees?	 More detail has been included in Section 4, new Section 6 and Annex H. Further work is needed and this will be progressed as an implementation project – see Section 7 This is now discussed more fully in Section 4 and Annex H
•	Will zone committees be able to set targets for their regions which take account of the particular circumstances of their zone, or could this undermine the regional focus?	 The targets will be set at the strategy level by the Steering Group, and reviewed by the Regional Water Management Committee. The zone implementation programmes will explain the extent to which each zone will contribute to the regional target
•	How were the zone boundaries drawn?	 This is explained more fully in Section 4. The detailed design of the zone water management areas will be progressed as an implementation project – see Section 7
•	Is there a risk that 10 zones each with between 10 and 20 members will spread available human resource too thinly?	 The size of the zone water management committees has been reduced to 7-10 members – see Section 4
•	Should zone committee members have to live within the zone?	The Steering Group remains of the view that the zone committees should be locally based or have a very strong affinity with the area, but acknowledges that they should be able to co-opt outside experts onto the committees as ex officio members

Governance issues continued How will cross zone issues be dealt with?

- This is now discussed in more detail Section 4. In essence the regional committee is there to address issues that cross zones.
- How can special interest capture be mitigated?
- There will be a balance in committee membership and the committees will operate on the basis of consensus decision making
- Should a couple of areas be selected and piloted?
- Start up of the water management committees will be managed sequentially and the lessons learned from the early movers fed back to other committees through the Water Executive
- What is the role of the Water Executive and its relationship with Environment Canterbury, and the Regional Water Management Committee?
- This is now set out in more detail in new Annex L
- What alternative options to the Water Infrastructure and Services Entity have been considered?
- A range of options was considered including relying on existing irrigators.
 It is possible there may be more than one water entity. The detailed design of the entity (or entities) will be progressed as an implementation project – see Section 7
- Is it feasible to appoint the zone and tripartite committees within the first quarter of 2010?
- The Steering Group has reviewed this and believes it is feasible

Biodiversity

- Should "indigenous biodiversity" be elevated in status in the principles and priorities?
- The Steering Group has reviewed this but believes the fundamental principles are soundly based and logically structured. They will provide a high level of protection and enhancement opportunities to indigenous biodiversity

Efficiency gains

- In the ordering of projects should efficiency measures be developed first, and only then following by storage facilities?
- As explained in Section 3, the adopted approach is an holistic one in which all the elements will be pursued in an integrated way rather than sequentially. However, efficiency measures will necessarily need to be considered and established early in the planning process
- What is meant by efficiency and will ratings developed take in to account not simply the type of irrigation system used but also, soil types, period of irrigation, irrigation types etc?
- The term water use efficiency is used to describe the amount of irrigation water used to produce a given level of output. The Steering Group recognises that the costs and benefits of achieving efficiency gains in particular locations will determine when and where efficiency gains can be made

Auditing and monitoring

- What level of regulation, monitoring, and enforcement, if any, is needed in addition to self-auditing?
- The Strategy proposes self management with external auditing by the regulator (Environment Canterbury). RMA plans will be necessary to give statutory backing to those parts of the zone and regional implementation programmes that need to influence consent decisions.

Land use practices

- Should there be more of a focus in the strategy on land management practices?
- The Steering Group agrees that land management practices will be a key element in the integrated management of water resources. However, it believes this is adequately explained in sections 4 and 5 of the document.
- Is the strategy focusing too narrowly on the effects of nitrogen losses on water quality? How should the ecological risk of phosphorous be reflected in the strategy?
- The Steering Group agrees that the strategy needs to consider all risks to ecological and drinking water uses including phosphorus.
- What is known of the local effectiveness or negative environmental effects of nitrification inhibitors?
- That is an important science question which will need addressing as part of assessing land management solutions.

The law on non-derogation of grant

Existing consent holders

- How will the principle of 'non-derogation of grant' be recognised and reflected within the strategy?
 - cannot be overridden by this strategy.
- Will existing consent holders be required to subsidise infrastructure investment in other parts of the region that will be for the benefit of other users (such as irrigators)?
- The intention is that the charges paid by consent holders should as far as possible reflect the costs they impose and the benefits they receive in taking and using water from the system
- Should new users have to contribute to environmental restoration caused by existing users?
- See comment above
- Should existing users be compensated for efficiency improvements i.e. be able to trade their surplus water?
- The possibility of the Water Executive compensating consent holders who give up water allocations is certainly one that will be considered during the implementation phase.

Water Conservation Orders

- Will existing Water Conservation Orders (WCO) remain in place under the strategy?
- The significant community investment in achieving WCOs and the certainty they provide for instream and abstractive users is acknowledged.
- It is possible that the development of implementation programmes will lead to requests for amendments to water conservation orders. Any such requests would need to be discussed with stakeholders and agreed by the zone and regional water management committees before being discussed with the Government in the Tripartite Group.
- Decisions on whether to change water conservation orders are made by the Government. Any amendments are likely to be considered only as a last resort and accompanied by strict mitigation.

Minimum flows versus environmental flows

- How will environment flows be defined?
- Will the strategy identify flows minimum low, flushing, and flood – for all significant water ways so that baselines could be established?
- Is there currently sufficient available information on the flow regimes and requirements of Canterbury streams and rivers?
- They will be defined in the Natural Resources Regional Plan
- The setting of environmental flows is part of Environment Canterbury's ongoing preparation of regional plans. Schedule K sets out the timetable for these.
- Environmental flow regimes need to be set based on existing information with community input because consent decisions cannot be delayed. It is reasonable to include a process of adjustment as more information becomes available

Trading/transfer of water

- What should the options be for consent holders who do not use their full allocation of water?
- What would the effect be of requiring that unused allocation remain in the river or stream?
- How will the proposed "brokering system" operate, and what differences are envisaged from the current transfer system?
- The details of how the brokering system will work will be developed as an implementation project – see Section 7
- See comment above
- See comment above

Infrastructure Should the emphasis in the strategy be on minimum environmental impact rather than ruling out particular storage options?	• The options for storage have been narrowed down in the course of developing the strategy. However the remaining details around infrastructure development will be developed collaboratively in the implementation programmes. There are number of strategic issues still to be resolved. In particular, these projects have yet to receive detailed assessments for consistency with the fundamental principles and the targets, and this may rule them out or significantly reduce
	their benefits from a purely water-use perspective.
Special legislation/legal validity	
 How does the strategy fit in with other legislative and regulatory frameworks – policies, plans, and other entities? 	 This is now discussed in new Section 6 of the document. Further work is needed and this will be progressed as an implementation project – see Section 7
 Could the objectives of the strategy be achieved without changing the Resource Management Act and without implementing all of the new bureaucratic structure proposed? 	See comment above
Targets	
 Should the targets be clearer, more specific, and measurable? For example, is the goal of 95% reliability too vague to be meaningful? 	 The target will be finalised as an implementation project with stakeholder involvement – see Section 7
New water	
Is the use of the term "new water" valid? Does the meaning of the term in the document need to be clarified as it could have a number of possible meanings?	 The references to "new water" have been amended to make the meaning clearer

Canterbury Water Management Strategy Revised targets

Background

The desired outcome of the CWMS is:

To enable present and future generations to gain the greatest social, economic, recreational and cultural benefits from our water resources within an environmentally sustainable framework.

The targets are an agreed way to measure progress toward this outcome. The targets include a set of goals applying from 2010 that reflect the fundamental principles. Targets are then set for 2015, 2020 and 2040 to provide a set of long-term environment, social, economic and cultural targets reflecting a sustainable development approach.

The approval of zone and regional implementation programmes will be dependent on the programmes addressing all targets relevant to the zone or region.

What do targets cover?

Targets have been developed for:

- 1. Ecosystem health/biodiversity
- 2. Natural character of braided rivers
- 3. Kaitiakitanga
- 4. Drinking water
- 5. Recreational and amenity opportunities
- 6. Water-use efficiency
- 7. Irrigated land area
- 8. Energy security and efficiency
- 9. Regional and national economies
- 10. Environmental limits

For each target area, a list of possible activities is included covering investigations, monitoring, RMA tools, infrastructure, and industry/education/community initiatives. These tables set out how the zone and regional actions align with and complement existing activities of Environment Canterbury, district/city councils and other agencies.

Environmental limits

The first nine topic areas covered by the targets are strongly influenced by the policy and planning framework of the Resource Management Act, and instruments under the Act – national water conservation orders, national environmental standards, regional policy statement, regional plans and district plans. A critical role of these instruments is to establish the environmental limits for water bodies. To recognise this role, a tenth target area covers the setting of environmental limits. Environmental limits are, in a water quantity context, environmental flows or water levels and, in a water quality context, catchment load limits or water quality outcomes/standards.

Many environmental limits are already in place through proposed and operative regional plans (refer Annex K), and Water Conservation Orders on the Ahuriri, Rakaia, Rangitata Rivers and Lake Ellesmere/Waihora. The CWMS places a priority on having environmental limits in place on all water bodies within the first two years of the strategy.

Environmental limits are set for the purpose of sustainable management as set out in Part 2 of the RMA, and require the decision-maker (usually the regional council) to consider all values in its decision-making. Environmental limits have been separated out as, by their nature, they integrate over all other target areas, with the final decision made through RMA instruments rather than zonal or regional implementation programmes.

Role of the targets

The targets will:

- Guide actions by the zone and regional committees
- Set a reporting framework for the strategy progress towards the targets will be reported annually
- Set clear direction to infrastructure proposals and to the development of efficiency and land management solutions by the regional and zone committees
- Apply in both urban and rural areas to all sources of contaminants.
 However there is an emphasis on irrigation-related effects as this is a key focus of the strategy.

The first nine target areas apply in each zone – it will be up to each zone committee to set out a programme of actions that best achieve the targets in their zone. These actions will be contained in the zone and regional implementation programmes. Achieving the targets will require liaison across boundaries and between the regional and zone committee.

How were the targets created?

The Targets have been subject to extensive stakeholder and public discussion as outlined:

Stakeholder meetings

Groups of stakeholders with common interests – farming, environment and recreation – were gathered to input into the initial draft of the targets. About 70 people were involved in this activity in mid/late 2009.

• Publication in the November 2009 Strategy Framework document This document contained a first draft of the Targets and was published in November 2009 with the endorsement of the Mayoral Forum.

• Interest Groups

Interest groups such as Dairy NZ, Horticulture NZ, Forest and Bird, Fish and Game, representatives of irrigation companies and many others individually considered the Targets and made comment. Special meetings were held with energy generators and with parties interested in economic targets to agree those particular targets. This involved 10-12 organisations in early 2010.

Public Consultation

The draft Targets were then distributed for wide stakeholder consultation and were listed on the web site for comment. They were sent to 800 people and organisations in February 2010 and 45 submissions were received and changes made to the Targets as appropriate.

Joint Collaboration

In April-June 2010 farming, recreation, conservation and environmental groups got together and further reviewed the Targets as one group. The total group was around 25 with sub-groups working on particular topics in early to mid 2010.

Steering Group

The CWMS Steering Group signed off the Targets in June 2010.

What are (and aren't) the Targets?

The Targets:

- Are the best attempt, within current knowledge, to specify commonly agreed achievement targets for the CWMS.
- Will experience "real world" testing in the zone and regional committees and with stakeholders and will be gradually refined
- Should be read as a whole, taking account of their general thrust as well as specific direction
- Are committed collaborative actions that will be genuinely and honestly pursued
- Reflect the parallel development ethos of the Strategy
- Will be reviewed in three years in the light of experience and new knowledge.

The Targets are not:

- Regulation or legislation
- Rules as in an RMA sense
- Just hopes, wishes or visions.

How will they be reviewed?

All of the strategy including the targets will be reviewed every three years by the Mayoral Forum and Ngāi Tahu. Regional and zone committees will be able to make recommendations into this review.

The targets are based on best available information and current understanding of future climate and land-uses. New information, markets trends and other changes may necessitate changes in the targets.

Completeness

To apply these targets effectively, it is essential that they are viewed as a whole and not each separately and in isolation. Targets inform each other and are designed to build a whole picture. In addition, these are regional targets. It is anticipated that there will be issues of application in specific zones due to particular zone characteristics. Commonsense is required in the interpretation of these targets in specific situations.

1. Ecosystem health/ biodiversity

The importance of healthy ecosystems is a key plank of the Canterbury Water Management Strategy as reflected in the fundamental principles. Protection and restoration of biodiversity/ecosystems requires a dual approach of action on-theground (for example, planting and covenants) and improved planning frameworks. A systems approach is needed because freshwater habitats and ecosystems are generally part of larger, connected systems, and biodiversity depends on wider decision on environmental flows and water quality standards.

Over time, restoration and protection of biodiversity will become a pre-requisite of any new or reconfigured development. In the meantime, the Immediate Steps Protection and Restoration Programme outlined in Annex I of the strategy will provide funding in the first five years for biodiversity protection and restoration. This funding will allow the regional and zone committees to address biodiversity outcomes in the short-term.

Braided rivers are a defining characteristic of Canterbury's biodiversity and landscapes. They are addressed in a separate suite of targets.

Goals

From 2010:

- Implement actions to correct the decline in freshwater species, habitat quality or ecosystems
- Implement actions to prevent further loss of ecosystem health in river mouth and coastal lagoons
- Prevent further loss of area of naturally occurring wetlands¹
- Maintain existing high quality indigenous aquatic and dryland ecosystems in intermontane basins and on the plains
- Identify and prioritise for protection lowland streams ecosystems in each zone.

By 2015:

- Protected and enhanced the ecological health of the best examples of lowland streams ecosystems in each zone
- Improved ecosystem condition in at least another 10% of lowland streams in each zone.

- (a) wetlands which are part of river, stream and lake beds;
- (b) natural ponds, swamps, marshes, fens, bogs, seeps, brackish areas, mountain wetlands, and other naturally wet areas that support an indigenous ecosystem of plants and animals specifically adapted to living in wet conditions, and provide a habitat for wildlife;
- (c) coastal wetlands above mean high water springs; but excludes:
- (d) wet pasture or where water temporarily ponds after rain (e)artificial wetlands used for wastewater or stormwater treatment except where they are noted for high ecological values;
- (f) artificial farm dams, drainage canals and detention dams;
- (h) reservoirs for firefighting, domestic or community water supply

¹ A naturally occurring wetland includes:

- Highlighted any high country spring-fed or foothill streams where ecosystem health is declining, and identified the cause with an action plan in place
- Protected all and restored at least two significant wetlands in each zone
- Identified where environmental flows are not met or require change to meet ecosystem health and biodiversity outcomes and implemented actions to rectify
- Identified areas where catchment load limits for nutrients are not met, prioritised areas and implemented actions to ensure there is no further enrichment
- Demonstrated, and included in implementation programmes, how land within the zone will be managed to achieve catchment load limits
- Achieved nutrient efficiency targets for the zone on all new irrigated land and 50% of other rural properties (and of properties within urban boundaries that apply nutrients over significant areas)
- Increasing annual trout spawning counts in identified important areas (based on a 5-year average) as an indicator of habitat availability for salmonid and indigeneous fish species
- No further reduction in the number and areas of existing salmon spawning sites²
- Understood any emerging contaminant risks and identified any at risk areas for targeted management
- Accelerated the current riparian restoration and management programme for Waihora/Lake Ellesmere and tributary streams.

By 2020:

- Improved condition and water quality in at least 60% of lowland streams and 60% of lowland lakes in each zone
- All foothill rivers and high country rivers and/or lakes either in good ecological health³ or better, or showing upwards trends
- An upward trend in diversity and abundance of native fish populations
- Protected all existing wetlands⁴
- A significant protection and restoration programme is in place on the most ecologically significantly river mouth or coastal lagoon in each management zone
- Increased the length of waterway with riparian management appropriate to aquatic ecosystem protection by 50% from 2010 figures
- Achieved nutrient efficiency targets for the zone on all new irrigated land and 80% of other land in major rural land uses (pasture, major⁵ arable and major horticulture crops), and have 100% of rural properties working towards those targets (and of properties within urban boundaries that apply nutrients over significant areas)

² Refer Unwin, M. (2006) Assessment of significant salmon spawning sites in the Canterbury Region, Environment Canterbury U06/59

³ Environment Canterbury Ecological Health Annual survey

⁴ This target may need to be revisited on basis on wetland inventory

⁵ Arable crops that cover at least 10% of arable area in Canterbury, horticulture crops that cover at least 10% of horticultural area in Canterbury.

 Made progress towards achieving environmental flow and catchment load limits.

By 2040:

- Achieved all environmental flow and catchment load limits
- Examples of thriving coastal lagoons, and lowland or spring-fed ecosystems in each water management zone
- Protected all wetlands
- 100% of lowland and spring-fed streams with at least good aquatic ecosystem health or showing an upward trend
- 80% of other rivers/streams and lakes with very good aquatic ecosystem health
- Maintained upland spring-fed streams and lakes in very good aquatic ecosystem health (no decline from 2010)
- Achieved nutrient efficiency targets for the zone on all new irrigated land and 100% of other rural properties (and of properties within urban boundaries that apply nutrients over significant areas)
- Understood any emerging contaminant risks and identified any at-risk areas for targeted management.

Activities

		Lead agency(s)
Investigation/ Monitoring	State of environment monitoring of all potential contaminants	Environment Canterbury
	Investigate opportunities to maintain and enhance biodiversity associated with water races and other water infrastructure (but giving recognition to the purpose for which they were designed)	
	Ecosystem health monitoring of all river types, lake ecosystem monitoring	
	Inventory of wetlands	
	Development of indicators for ecosystem health of coastal lagoons and lakes	
	Understand drivers of change in lowlands eco- system health and viability of restoration/repair	
	Baseline information on extent of riparian vegetation	
	Improving understanding how land cover in upper catchment influences water yield	
	Develop other measures of the availability of fish habitat particularly for indigenous species	
RMA tools	Water quality standards and catchment limits for contaminants for surface and groundwater	Environment Canterbury
	Environmental flows for surface and groundwater	
	Resource consents - conditions and monitoring	
	National policy statements and national	

	environmental standards			
	 Control of vehicle access to and use of riverbeds 			
	 Control of structure that may be barriers to fish passage 			
	Fish screen guidelines and conditions			
	 Management of limits in response to monitoring results 			
Incentives	 Link to water supply agreement for individual properties 	Water Executive		
Education,	Immediate Steps restoration programme	Regional		
community, industry/	Riparian management	committee Zone committee		
sector	Pest and weed management			
initiatives	Use and classification of artificial and modified			
	water bodies – water races/drains			
	water bodies – water races/drainsReinstate/construct wetlands			
	•			
	Reinstate/construct wetlands			
	 Reinstate/construct wetlands Translocation of species Management of land-use adjacent to rivers to 			
	 Reinstate/construct wetlands Translocation of species Management of land-use adjacent to rivers to protect/enhance aquatic biodiversity 			
	 Reinstate/construct wetlands Translocation of species Management of land-use adjacent to rivers to protect/enhance aquatic biodiversity Prevention of stock access to waterways 			
	 Reinstate/construct wetlands Translocation of species Management of land-use adjacent to rivers to protect/enhance aquatic biodiversity Prevention of stock access to waterways Extension services re riparian options Management of water use to prevent loss of 			

Tools

- Immediate Steps restoration programme and funding (funded in initial stages by Environment Canterbury)
- Canterbury Biodiversity Strategy (partnership facilitated by Environment Canterbury)
- Environment Enhancement Fund and Living Streams (Environment Canterbury initiatives)
- Biodiversity protection and restoration funding through development levy
- AquiferSim Understanding aquifer flows tool developed by collaboration of Crown Research Institutes
- Nutrient models- Understanding nitrate contributions from land uses and potential for best practice to reduce contaminants
- Department of Conservation Waters Of National Importance and other databases and analysis tools

Comment

Environment Canterbury <u>Annual Report 08/09</u> showed 55% of foothill streams and 10% of lowland streams were graded with fair, good or very good ecosystem health. For 2009-10 the equivalent statistics are 81% of foothill streams and 24% of lowland stream were graded with fair, good or very good ecosystem health

2. Natural character, processes and ecological health of braided rivers

Braided rivers are a defining characteristic of Canterbury's biodiversity and landscapes. The seven alpine rivers that contribute 88% of the flow within the region - Clarence, Waiau, Hurunui, Waimakariri, Rakaia, Rangitata, Waitaki - are all braided. Other foothill rivers are braided or have braided reaches. The beds, riparian wetland/springs, riparian margins and floodplains of braided rivers support many of the regions endangered and rare species – birds, plants, fish, lizards and insects.

The flow of sediment and river bed material is critical to the braided nature of these rivers, so making sure the bed and floodplains are reworked by floods at close to a natural frequency is important. Similarly water quality is a key feature of a braided river. In addition, to control of water flows and water quality there is a need to manage gravel extraction weed control, land-use on the floodplains and river control works because these are also key influences on the state of braided rivers. The Immediate Steps Protection and Restoration Programme outlined in Annex I recommends weed and pest control, management of vehicle use and other bed disturbances, and stock exclusion as priority actions for braided rivers.

Goals

From 2010:

- Maintain the braided character of all Canterbury's braided rivers by
 - Maintaining the upper catchments of Canterbury's alpine braided rivers as largely natural ecosystems and landscapes
 - No new dams on the mainstem of major alpine braided rivers
 - Maintaining the extent of active floodplains, flow variability and sediment flow processes including when undertaking river protection works, land-use change or deliberate vegetation stabilisation
 - Supporting the dynamics of river mouths and coastal processes
- Implement actions to correct the decline in useable braided river bird habitat.

By 2015:

- Identified where environmental flows do not include flood peaks, flow variability, flood periodicity, and channel forming flows and implemented actions to rectify
- Protected the indigenous habitats in riparian wetlands, springs and the lagoons associated with braided rivers
- Enhanced and protected of breeding population of indigenous braided river birds.

(Note restoration of lowland streams covered under biodiversity)

By 2020:

- Protected significant habitat for a full range of indigenous braided river flora and fauna
- Protected and enhanced the habitats in riparian wetlands, springs and the lagoons associated with braided rivers
- Made progress towards achieving environmental flows.

By 2040:

- Achieved all environmental flows
- Canterbury's braided rivers show the dynamic, braided nature typical of such rivers
- All indigenous braided river-dependent species are showing positive trends in abundance and health
- Increase habitat area usable by all species of braided river indigenous birds.

Activities

		Lead agency(s)		
Investigation/ Monitoring	 Land tenure mapping Mapping and clear definition of floodplains including recognition of stopbanks 	Environment Canterbury		
	Mapping of river bed habitat status			
	The habitat of the full range of braided river flora and fauna and associated habitat is mapped			
Resource Management Act tools	 Environmental flows, particularly variability at high flows 	Environment Canterbury		
Act tools	Control of structures			
	Fish screen and passage	Water Executive		
Incentives	 Immediate Steps restoration programme Regional storage plan sets strategic requirements for new water storage 			
	Water supply agreements			
Education, community,	Immediate Steps restoration programme Regional and zo	one committee		
industry/ sector	River bed activities			
initiatives	Vegetation clearance/management			
	 Pest control (animal and vegetation) 			
	Riparian management			
	Design of river control works Environment Ca	interbury		
	 Use of flood protection/river control works consistent with braided river character 			
	Prevention of stock access			
	Control of vehicle access			
	Managing gravel extraction			

3. Kaitiakitanga

Kaitiakitanga entails the active protection and responsibility for natural and physical resources by tangata whenua. Exercise of kaitiakitanga requires both a role in decision making and the achievement of environmental outcomes. The governance at zonal, regional and national scales under this strategy is therefore very important to the achievement of kaitiakitanga.

Ongoing tripartite discussions between Ngāi Tahu, the Crown and Canterbury local government will lead to increased clarity around the arrangements and commitments needed to give effect to the Treaty of Waitangi relationship as it relates to water management in Canterbury. That process may require changes and adjustments in these targets.

Goals

From 2010:

- Prevent further decline in the quality or quantity of water bodies used as a drinking water supply to marae and associated papakāinga
- Prevent further loss or degradation of Ngāi Tahu nominated wāhi taonga
- Increase understanding in each zone of the customary values and uses associated with specific waterbodies or parts of waterbodies
- Involve Papatipu Rūnanga in the Immediate Steps restoration programme and the setting of priorities
- Formally recognise Te Rūnanga o Ngāi Tahu Freshwater Policy and, in each zone, work towards resolving issues related to Ngāi Tahu policies on:
 - o environmental flows that afford protection to instream values
 - o direct discharge of point source contaminants to water
 - o the unnatural mixing of water sourced from different waterbodies
 - o addressing non point source pollution through a range of measures including regulatory control.

By 2015:

- Protocols for the recognition and exercise of mana, including kaitiakitanga within the Ngāi Tahu rohe, are implemented
- All degraded wāhi taonga and mahinga kai⁶ waterways nominated by Ngāi Tahu have an active restoration programme in place that responds to cultural priorities
- A report on the health of all Ngāi Tahu nominated waterbodies using Ngāi Tahu Cultural Health Monitoring Tool
- Identified customary uses (current and potentially restored) for all waterways
- Iwi Management Plans in place for all zonal areas
- Institutional capability within local government to adequately recognise and provide for the principle of kaitiakitanga in water management

⁶ Mahinga kai - traditional food and other resources and the areas that they are sourced from.

- A formal co-governance arrangement (developed in partnership by Ngāi Tahu, the Crown and Canterbury local government) for the active management of Te Waihora (Lake Ellesmere) and its catchment
- A programme for identifying cultural preferences for river and stream flow agreed in each zone
- A system for appointing Ngāi Tahu tangata tiakiwai (water guardians) that have formal recognition and support from local government is established
- Work and research has commenced on establishing a mahinga kai food gathering standard

By 2020:

- Increased the abundance of, access to and use of mahinga kai
- Further co-governance arrangements (developed in partnership by Ngāi Tahu, the Crown and Canterbury local government) for the active management of a nominated waterbodies in North and South Canterbury
- Integrated Ki Uta Ki Tai⁷ environmental management philosophies into zonal and regional management planning
- All marae and associated papakāinga have access to high quality drinking water
- At least one Ngāi Tahu tangata tiakiwai is appointed within each zone
- A mahinga kai food gathering standard is confirmed and implemented as a water quality monitoring tool.

By 2040:

- Protection, in accordance with Ngāi Tahu values and practices, of waahi taonga and mahinga kai waterways
- Kaitiakitanga is a normalised and an integrated practice of water management.

Activities

Lead agency(s) Cultural mapping - identification of wahi taonga Environment Investigatio and mahinga kai, including opportunity mapping Canterbury ns/ and **Monitoring** Ngāi Tahu Implementation and ongoing/regularly programmed application of Ngāi Tahu cultural health monitoring system Reports on the state of waterways in a takiwā Resource Engagement regarding the practical means by Environment Management which resource management agencies and users Canterbury and Act tools can integrate into their own resource Ngāi Tahu management practice the restrictions imposed by a rahui⁸, and the outcomes sought by the rahui (or other cultural management mechanism).

 $^{^{\}rm 7}$ A mountains to the sea approach to water management

⁸ Rahui Restrictions on use of a resource for purposes of conservation, to ensure the sustainability of a resource, and safeguard long-term availability.

	 Development of protocols for the recognition and exercise of mana including kaitiakitanga. Identify the full range of mechanisms that support or limit the exercise of kaitiakitanga under the Act 	
Incentives	 Immediate Steps restoration programme and access of papatipu runanga to funds for protection and restoration of waahi taonga. 	Water Executive
Education, community, industry/sector initiatives	 Information is available to stakeholders regarding the position of Ngāi Tahu on important water issues and appropriate management strategies for water resources over which they are kaitiaki. 	Ngāi Tahu
	 Development of information and training for resource management staff and the general public regarding the importance of cultural indicators, honourable implementation of the treaty relationship and kaitiakitanga values. 	
	• Education of resource users and wider public by Ngāi Tahu of the existence of rahui, its purpose and means for the restriction is to be observed.	

4. Drinking water

The quality and quantity of drinking water supply depends on management of point sources and non-point sources of contaminants in drinking water supply catchments/aquifers, land-use in the catchment/recharge area and on the treatment provided by the local authority. Management of non-point source contaminants from land-use is a key focus of this strategy. This target has an emphasis on nitrate in groundwater, complemented by investigations into new and emerging contaminants. The activities recognise the important role water supply and treatment infrastructure, and health authority/regulation in the provision of drinking water.

Goals

From 2010:

- For those communities that currently have access to untreated and safe drinking water, implement actions to ensure the source water quality remains high enough to meet the current Drinking Water Standards for New Zealand⁹ without treatment
- Prevent further decline in source water quality for those communities that currently have to treat drinking water, such that this requires increased level of treatment or monitoring requirements
- No new activities in a drinking water catchment that reduce access to sufficient quantities of drinking water supplies.

By 2015:

- Set catchment load limits for nitrate consistent with drinking water quality targets for each zone, identified priority areas where targets are not met and implemented actions to ensure there is no further enrichment
- Demonstrated, and included in implementation programmes, how land within the zone will be managed to achieve catchment load limits
- Emerging contaminant risks are understood and any at risk areas identified for targeted management, and a remedial programme underway.

By 2020:

 Achieved nutrient efficiency targets for the zone on all new irrigated land and 80% of other land in major rural land uses (pasture, major¹⁰ arable and major horticulture crops), and have 100% of rural properties working towards those targets (and of properties within urban boundaries that apply nutrients over significant areas)

- A demonstrable decrease in nitrate concentrations in shallow groundwater in priority areas is achieved
- There is an increase in the percentage of the population supplied with water that meets the New Zealand Drinking Water Standards for healthbased determinants
- Understood any emerging contaminant risks and identified any at risk areas for targeted management and a remedial programme underway.

 $^{^9}$ Drinking water standards for New Zealand 2005 Ministry of Health, New Zealand 10 Arable crops that cover at least 10% of arable area in Canterbury, horticulture crops that cover at least 10% of horticultural area in Canterbury.

By 2040:

- Average annual nitrate levels in all groundwater wells¹¹ in Canterbury are below 50% of the maximum allowable value for drinking water
- Nitrate levels in community drinking wells are below the maximum allowable value of drinking water
- Achieved nutrient efficiency targets for the zone on all new irrigated land and 100% of other rural properties (and of properties within urban boundaries that apply nutrients over significant areas)
- Understood any emerging contaminant risks and identified any at risk areas for targeted management and a remedial programme underway

Activities

		1				
		Lead agency(s)				
Investigations/ monitoring	 Two – four years to apply AquiferSim throughout region and understand carrying capacity of N for each groundwater zone – will help understand present and projected dynamics in groundwater and impacts of increasing land-use intensification 	Environment Canterbury supported by Crown Research Institutes, health authorities and				
	Ministry of Health information on current status and risks to drinking water	industry research				
	Shallow groundwater monitoring programme (understanding risks to private water supply wells)					
	Obtain better Canterbury-specific information on leaching rates and best practice potential and appropriate nutrient models and install lysimeter network to give relevant data to test					
	Catchment load limits defined for nitrates in all groundwater zones					
	Assess the need for limits of other contaminants – microbial, chemical					
	Research programmes looking at emerging contamination issues					
	Identification of hot spots where land use may need local-specific control					
	Investigations re availability, feasibility and cost of alternative or improved land use practices					
	Ongoing monitoring of aquifer and river water quality					
	 State of environment monitoring of all potential contaminants – and of aquifer flows, farm management practices 					

 $^{^{11}}$ The average of all the measurements taken in each well in the year... $\,$

	 Drinking water risk management plans Intervention studies for drinking water catchments (surface water) to understand economics of treatment in relation to improving water source quality 	TLAs/health authorities			
Resource Management Act tools	 Land-use practice improvements encouraged by resource consent Point source resource consents Link water quality considerations into environmental flow decisions 	Environment Canterbury and zone committees			
	 Regulatory framework to complement other initiatives Management of limits in response to monitoring results 				
Incentives	Water supply agreements – land use practices requirements	Water Executive			
Infrastructure	 Investment in water treatment, stormwater and waste water systems 	TLAs			
Education, community, industry/ sector initiatives	 Promoting nutrient budgeting and management such as primary sector water partnership, fertilizer companies Industry extension/advisory services 	Zone committees Sector groups and TLAs			
	 Education for wider community about expectations and standards of drinking water 				
	Education programmes regarding the present and projected dynamics in groundwater and impacts of increasing land- use intensification				

Available tools

- AquiferSim Understanding aquifer flows tool developed by collaboration of Crown Research Institutes
- Nutrient models to understanding nitrate contributions from land uses and potential for best practice to reduce contaminants
- National Environmental Standard for Sources of Human Drinking Water (operative 2008)
- Intervention studies for drinking water catchments (surface water) to understand economics of treatment in relation to improving water source quality
- Central government fund for small communities to improve drinking water supply.

5. Recreational and amenity opportunities

Recreational and amenity opportunities provided by Canterbury's water bodies are of social, cultural and economic benefit to the region. There is no consistent information source on the extent and quality of water-related recreational activities in Canterbury, with the exception of the angler surveys by Fish and Game. Without this information, the benefits of recreation including tourism benefits cannot be accurately described/measured. Information on existing recreational use is an important first step in developing more detailed targets.

Goals

From 2010:

• Maintain the existing diversity and quality of water-based recreational sites, opportunities and experiences.

By 2015:

- At least 80% of river bathing sites graded as suitable for contact recreation
- A positive trend in the availability and/or quality of fresh water angling opportunities. An increase in freshwater angler numbers (or catch rate) assessed over a 5 year average
- A positive trend in the availability and/or quality of recreational opportunities ¹² in each zone
- Identified where environmental flows are not met or require change to meet recreational outcomes and implemented actions to rectify.

By 2020:

- Of the lake and river sites used for contact recreation¹³, an increase in the percentage of them that meet recreational water quality guidelines
- A positive trend in the availability and/or quality of recreational opportunities in each zone
- Made progress towards achieving environmental flows.

By 2040:

- Achieved all environmental flows
- Restored fishing opportunities in most lowland streams in each water management zone
- Restored at least one major fresh water recreational opportunity in each zone that is not currently available in 2010.

Activities

Investigation/
Monitoring

• Need to map and better understand recreational opportunities available at present, where activities occur and trends
• Better understanding what contributes to the quality of recreational experiences and differences among natural and artificially

 $^{^{12}}$ Following on from a baseline survey of existing opportunities (see activities)

¹³ Contact recreation sites are selected by local authorities

	 State of environment monitoring of all potential contaminants Results of Fish and Game angler survey 	Environment Canterbury
	 New Zealand Guidelines for Cyanobacteria in Recreational Fresh Waters (2009 	
Resource Management Act tools	 Environmental flows, particularly variability at high flows Control of structures Water quality standards and catchment limits for contaminants Fish screen and passage (Fisheries act) 	Environment Canterbury Department of Conservation
Incentives	 Regional storage plan sets strategic requirements for new water storage some of which relate to protection, restoration and provision of new recreational opportunities, and to identify recreational opportunities that may be lost (substitutability principle) 	Regional committee
Education, community, industry/sector initiatives	Prevention of stock accessManagement of vehicle access	Environment Canterbury

Comment

Environment Canterbury 2008/9 Annual report – 85% of lakes and 55% of river bathing sites were graded as suitable for contact recreation. The equivalent statistics for 2009/10 are 85% of lakes and 56% of river bathing sites were graded as suitable for contact recreation.

6. Water use efficiency

Efficiency of water use is a major theme of the Canterbury Water Management Strategy alongside Infrastructure and Biodiversity protection and restoration. Defining "efficiency" is not straightforward, particularly in irrigation where water use varies, with soil type, crop type, and varies from month to month and year to year with climate. Water use efficiency must be addressed in context of the other targets because some actions that improve water use efficiency can be detrimental to energy efficiency and biodiversity protection. Development of benchmarks is therefore part of the targets. There is a concentration on irrigation water use but targets for community water supplies and other uses have been included.

Goals

From 2010:

- No decline in the efficiency of water use
- Initiate the development of models/benchmarks of reasonable and efficient use of water in irrigation.

By 2015:

- Established and reported against a benchmark of current water use efficiency for irrigation, community (potable, industrial and commercial) and stockwater
- 60% of water used for irrigation is operating according to best practice water use.

By 2020:

- 80% of water used for irrigation and stockwater is operating according to best practice water use
- Reduced water used for community water supply by 10% (measured in litres per person per day) compared to that used in 2010
- Increased the benefits gained per unit of water so that the volume of water beneficially used (used in production of crops, electricity, or commercial uses) in each zone as a proportion of the volume of water taken is, on average, 5% greater than that achieved in 2010.

By 2040:

- Implemented best practice water use on all irrigation, stockwater and industrial/commercial use in Canterbury
- Increased the benefits gained per unit of water so that the volume of water beneficially used (used in production of crops, electricity, or commercial uses) in each zone as a proportion of the volume of water taken is, on average, 25% greater than that achieved in 2010
- Reduced water used for community water supply by 20% (measured in litres per person per day) compared to that used in 2010.

Activities

		Lead agency(s)		
Investigation/ monitoring	 Models of reasonable water use over an irrigation season for all combinations of land- use, climate and soils in Canterbury 	Industry sectors		
	In 2010 establish benchmarks of water use for major irrigated land uses in Canterbury			
	 Establishment of a measure of water use efficiency for each sector- benchmark existing use and best practice - include irrigator type as a variable. 			
	 Investigate land use practices that use less water 			
Resource Management Act tools	Consent conditions	Environment		
	Efficiency standards in regional plans	Canterbury		
Incentives	Water supply agreements	Water Executive		
	Consent reliabilities			
Education, community,	 Industry standards for irrigation design and operation 	Industry sectors, regional and		
industry/ sector initiatives	 Community water supply strategies and asset management plans 	zone committees, TLAs		
	 Replacement and/or gradual upgrading of irrigation equipment and stockwater/community water supply distribution systems 	-		
	 Household and farm extension services and education initiatives 			

Available tools

 Water measuring, recording and reporting – as per proposed Resource Management Act regulation on Measurement of Water Use (initially due to be a regulation in 2009 – now proposed for 2010).

7. Irrigated land area

Increasing irrigated area and reliability is a key driver for this strategy. There is an estimated 1.3 million hectares of irrigable land in Canterbury, of which 500,000 hectares is currently irrigated. The target for irrigated area and reliability will be refined through:

- the regional storage plan and zonal implementation programmes
- more definite location-specific knowledge on the potential for efficiency improvements
- testing of infrastructure proposals against the fundamental principles
- setting of environmental limits and
- refining of financial viability/funding mechanisms.

Goals

From 2010:

• No reduction in irrigated land area in Canterbury or in overall reliability with each zone.

By 2015:

- A system of regionally distributed rural water infrastructure for the storage and distribution of water that provides reliable water to all irrigated land has been designed, timetabled, costed and staged. The system has been demonstrated to align with the principles and targets of this strategy
- Decided mechanisms for funding infrastructure and the ongoing operation of the strategy
- Started on infrastructure (or reconfiguration of existing consents) that facilitates efficiency improvements and is linked into the regional storage plan
- Specified, for each zone, their infrastructure requirements consistent with the regional storage plan, and the principles and targets of the strategy
- Increased the area of irrigated land and/or reliability of irrigation.

By 2020:

- Started construction of regional storage and improved reliability of supply for at least 50% of irrigated land
- Started construction of infrastructure identified in zonal implementation programmes.

By 2040:

- A substantial increase in the reliability of supply and the area of land irrigated in Canterbury all of which has demonstrated high standards of riparian, nutrient and water use management, and has been shown to be consistent with the principles of the strategy. An indicative target is 850,000 hectares of irrigated land with at least 95% reliability
- Improved reliability of supply for all irrigated land.

Activities

Activities		Lead agency(s)
Investigations	Understand reliability of existing irrigation given improved/revised environmental flows for surface and groundwater	Environment Canterbury with industry
	Understand potential for managed aquifer recharge	
	Clear delineation of areas where irrigation/intensification is not appropriate given biodiversity, water quality or other issues	
	 Regional storage plan – sustainability and financial viability assessment of storage and distribution options 	Water Executive/ Regional committee
	Understand potential for efficiency improvements – where and how much and by what means	Zone committees
	Storage planning will be thoroughly researched regarding water availability, geological suitability and environmental impacts	
Resource Management Act tools	Consents – tested against strategy and implementation programmes	Environment Canterbury
Incentives	Reliable water supply	Water Executive
Education, community, sector initiatives	Link to water use efficiency	Zone committees

Available tools

- Data on water use
- Water measuring, recording and reporting as per proposed Resource Management Act regulation on Measurement of Water Use (due to be a regulation in 2009 – now scheduled 2010)
- Agricultural production statistics and resource consent information to understand irrigated area.

Figure 1: Central Canterbury irrigation areas from satellite imagery

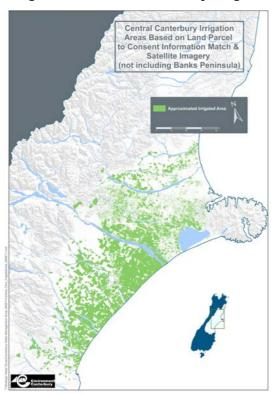


Figure 2: Location of all irrigation takes in Canterbury, classified by consented irrigated area

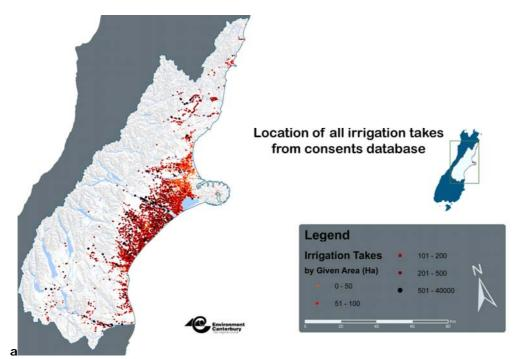
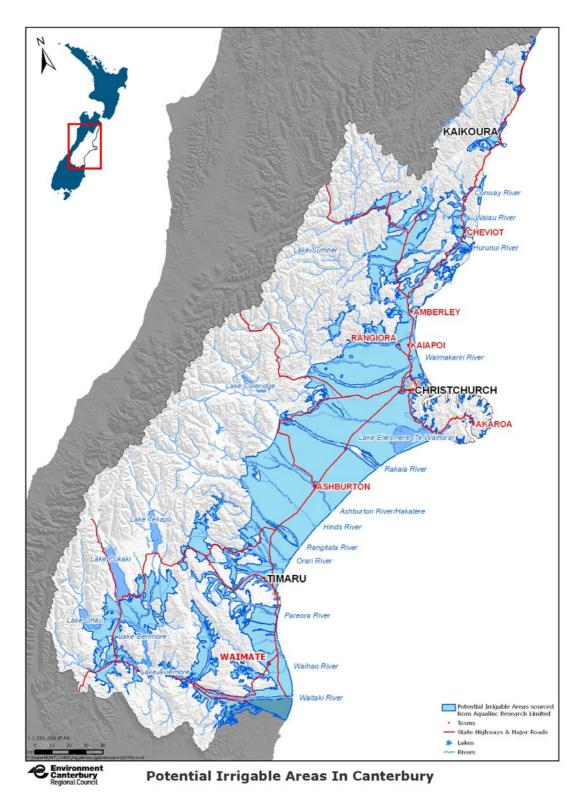


Figure 3: Potentially irrigable areas



Over the course of development of the Canterbury Strategic Water Study, a number of a preliminary assessments of potentially irrigable land area were made. Note that these are indicative only and are included to illustrate the potential scope of various development options, rather than specific proposals.

8. Energy security and efficiency

Canterbury's water bodies play a critical role in the provision of renewable energy and security of electricity supply in New Zealand. The existing hydro-electricity infrastructure in Canterbury is nationally important and its use, because it is already in place and paid for, is economically efficient for New Zealand. Canterbury's storage capacity can also act as an enabler for other renewable generation technologies, such as wind, which rely on the generation from hydro storage being available on demand. Hydro generation with storage is key to wider implementation of renewable generation technologies. New infrastructure and additions to existing irrigation infrastructure has considerable potential to increase electricity generated in the region.

These targets require that the zone and regional committees preserve the existing contributions of hydro-generation, the potential for new generation, and changes to demands for electricity. In addition, they promote the ability for new infrastructure to provide both electricity and irrigation water. Energy use is very closely linked to water user efficiency and many of the activities under water use efficiency relate to energy use (but have not been repeated in this section)

Goals

From 2010:

- Maintain Canterbury's existing contribution to New Zealand's security of electricity supply
- Seek opportunities, as part of design and planning for new infrastructure, to reduce electricity used in the use of water, to provide for multiple use, and to factor generation into existing irrigation infrastructure.

By 2015:

- Identified and implemented opportunities to reduce electricity used in the use of water
- Started projects to generate electricity from existing irrigation infrastructure.

By 2020:

• Increased the productivity per unit of electricity – per hectare consumption for irrigation sector and equivalent measures in other sectors.

By 2040:

- Factored efficient use of electricity in all irrigation infrastructure
- Reduced the energy used per hectare for irrigation in Canterbury compared to that used in the 2010/11 season
- Generate at least 40-45% of the power used by irrigation in Canterbury from irrigation infrastructure (including multi-use hydro and irrigation systems) within Canterbury¹⁴ and other renewable on-farm sources.
- Maintain or increase Canterbury's contribution to New Zealand's security of electricity supply.

¹⁴ This target will require adjustment once regional infrastructure plan and the potential for efficiency and generation gains are known.

Activities

		Lead agency(s)
Investigation/ monitoring	 Understand current electricity use and potential for efficiency gains 	Water Executive Power companies
	 Understand projected irrigation and energy profile up to 2040 	Environment Canterbury
Resource Management Act tools	 Make energy production (and complementary use of water) part of development proposals to store water 	Zone committees
	Enable consenting of multi-use proposals	
	 Reconfiguration of consents (noting that the strategy seeks reconfiguration on a voluntary basis) 	
Education, community,	 Scope and prioritise Combined hydro- electricity and irrigation projects 	Irrigation/hydro- electricity
industry/ sector initiatives	 Understanding contribution of existing hydro- electricity infrastructure to New Zealands electricity system 	sectors Regional and zone committees
	 Installation of generation facilities on existing irrigation infrastructure 	
	 Use of pipes to deliver water to properties under pressure from gravity 	

Comment: The viability of generating electricity from irrigation supply systems has recently improved. The main barriers are information and capital. There is potential to better integrate irrigation water supply and energy generation, as well as reducing energy use.

9. Indicators of regional and national economies

All actions in this strategy should contribute to improved quality of life and economic prosperity in Canterbury. This set of targets measures the combined effects of many of the other targets. It is acknowledged that some of these targets such as regional GDP are influenced by initiatives outside this strategy, but it is considered important that the zone and regional committees evaluate how their implementation programmes will contribute to economic wealth. These economic targets will require reassessment as the regional infrastructure programme, economic assessments, potential for efficiency improvement, ecosystem services and recreational benefits are further understood.

Goals

From 2010:

- No decline in the contribution water makes to Canterbury economy "as measured through value added" (economic impact)
- Any assessment of regional economic value factors in externalities (e.g. water quality treatment costs, climate change emissions, changed recreational values) and the cost of environmental repair and restoration

By 2015:

Increased the "value added" and employment per unit of water

By 2020:

- Increased production through the direct application of water to agriculture contributes an additional \$0.4 billion per annum value-added to the Canterbury economy. Note this is an indicative target and will need revision as the regional infrastructure plan and associated externalities are fully evaluated, designed and costed
- Measures in place to assess the economic wealth benefits of freshwater biodiversity (and other ecosystem services) and recreational use of water.

By 2040:

- Increased production through the direct application of water to agriculture contributes an additional \$1.7 billion per annum value-added to the Canterbury economy. Note this is an indicative target and will need revision as the regional infrastructure plan and associated externalities are fully evaluated, designed and costed
- Recognised and reported on the employment benefits (direct and indirect) that arose from the CWMS
- Increased Canterbury's contribution to national GDP from 15% to 20%, of which 2% is attributable to increased production and better water management
- A demonstrable increase in economic wealth due to biodiversity protection and improvement, and increased recreational use of water resulting from implementation of the CWMS.

10 Environmental Limits

The Environmental limits referred to in this target are-

- Environmental flows and water levels (water quality)
- Catchment load limits or water quality outcomes/standards (water quality) Water quantity and quality limits are interconnected. Limits therefore need to be set and reviewed with regard to these complex relationships.

Environmental limits are set for the purpose of sustainable management as set out in Part 2 of the RMA, and require the decision-maker (usually the regional council) to consider all values in its decision-making.

Implementation of environmental limits for all waterbodies is a priority for this strategy. Some are already in RMA planning documents. This is predominantly a role for the regional council (other than when a national RMA instrument such as a Water Conservation Order, National Policy Statement or National Environmental Standard is used).

Alignment between the implementation programmes and RMA instruments will occur through:

- Incorporating the fundamental principles and approach of the CWMS in the water quantity and quality part of the Regional Policy Statement (refer Annex). Regional plans must give effect to the RPS
- Both regional and local councils will be asked to approve implementation programmes before they are finalised. This reduces potential for development of options that conflict with council policy
- Regional and Zone Committees can recommend changes to regional or district plans for consideration by councils.

Goals

By 2015:

- Set environmental flows¹⁵ for surface streams, rivers and groundwater that are consistent with the fundamental principles of the CWMS and that:
 - o are consistent with ecosystem health and biodiversity targets
 - o for all braided rivers include flood peaks, flow variability, flood periodicity, and channel forming flows to maintain their braided character and ecosystems
 - o afford protection to instream values identified in Ngāi Tahu policies
 - o are consistent with the recreational uses of the water body; and
 - o consider all the target areas of this strategy.
- Set catchment load limits for nutrients for each water management zone that are consistent with the fundamental principles of the CWMS and that:
 - are consistent with ecosystem health, drinking water and biodiversity targets
 - o afford protection to instream values identified in Ngāi Tahu policies
 - o are consistent with the recreational uses of the water body; and

-

¹⁵ Many of these are already in place through RMA plans

- o consider all the target areas of this strategy.
- Established and begun to implement a programme to apply environmental flows to existing consents.

By 2020:

- Review of environmental flows and catchment load limits in response to changing monitoring information, new understanding and technologies, and if requested by regional and zone committees
- Established and begun to implement a programme to review existing consents where such review is necessary in order to achieve catchment load limits.

By 2040:

- Review of environmental flows and catchment load limits in response to changing monitoring information, new understanding and technologies, and if requested by regional and zone committees
- Environmental flow and catchment load limits achieved in all waterbodies.

Annex H

Integrated management framework

This annex provides more details about how the integrated management framework will work in practice.

1. Implementation programmes

Zone Implementation Programme

Each zone will develop a draft Zone Implementation Programme during the first year of operation (proposed for 2010) to deliver to the strategy's fundamental principles and achieve the Targets. The content of the Zone Implementation Programme is envisaged as follows:

- a stocktake of water supplies and uses (both in and out of stream) within the zone
- a stocktake of current community initiatives and Resource Management
 Act plans that operate in or affect the zone, eg resource care groups,
 water user groups, relevant Iwi Management Plans, Resource Management
 Act plans, environmental restoration activities, etc
- identification of performance criteria for the zone to meet the target. This will involve projecting future needs/trends, covering:
 - urban/town/rural domestic supply
 - o environmental restoration
 - o zone scale infrastructure and its environmental impact
 - o reconfiguration of allocations between surface and groundwater
 - water efficiency improvement
 - o customary use
 - o recreational provision
 - o land use intensification/reduction
 - o land use practices
- identification of deficiencies/barriers to achieving the targets, covering the following issues:
 - flow regimes
 - o land use impacts
 - o infrastructure provision, governance and operation
 - o current allocations to all uses
 - other barriers specific to the zone (eg weed and pest control on riverbeds)
 - o a research plan that assists in the above
 - $\circ\quad$ an income (via targeted rate and/or other sources) and expenditure plan
 - o a program of priority actions (with caveats).

Programme development process

The Zone Water Management Committee will then co-ordinate the development of the Zone Implementation Programme, actively supported by staff from the Water Executive with administration provided by the relevant TLA. The Committee will invite expert comment, analyse existing information and invite community input.

The draft Zone Implementation Programme will be further consulted on with the community over a 2 month period following the draft release. Zone Committee members will be actively engaged with the community in this period.

Once finalised, the Zone Implementation Programme will be forwarded to the Regional Water Management Committee.

Regional Implementation Programme

The regional priorities identified in the Zone Implementation Programmes will form the basis of the Regional Implementation Programme (Region Implementation Programme).

In addition, the Regional Implementation Programme will include issues that are regional and national in nature, and cross-boundary issues that arise from the Zone Implementation Programme process.

The Regional Implementation Programme will address issues that cannot be effectively addressed at the zone level and where there is commonality across the region. These may include (in order of issues most critical to address regionally to those that can be addressed at zone level):

- water demand and storage and distribution options that cross zone boundaries
- protection of outstanding landscapes, natural features and areas of conservation value, such as braided rivers
- tools to ensure water allocation is managed in the public interest
- water brokerage tools for improving the configuration of existing consents, efficiency of water use, and land management practices.
- biodiversity issues that cross zone barriers
- environmental limits for surface and groundwater quality and quantity
- "at risk" catchment determination in relation to environmental limits and cumulative effects.

The final three points could be addressed between Zone Water Management Committees rather than at a regional level.

The Regional Implementation Programme will:

- combine the priority list of projects from Zone Implementation Programmes
- identify what is needed at the regional level to:
 - o ensure the Zone Implementation Programme's priorities can be achieved
 - o ensure the strategy targets can be met
 - o ensure progress to the targets can be monitored and measured

- identify barriers to progress
- provide policy direction to zones on:
 - meeting fundamental principles
 - o management of braided rivers
 - transfer/reallocation of consents
 - o inter-zone transfer of water
 - o provision of significant infrastructure
 - the range and quality of recreational experiences sought
 - interaction of Zone Implementation Programmes/ Regional Implementation Programme with regional planning processes – Regional Policy Statement, Natural Resources Regional Plan
 - engagement with national policy and planning processes energy strategy, National Infrastructure Plan
 - o monitoring, cost assignment
- identify priorities, bring together mutually beneficial projects, sequence projects
- formulate a budget
- recommend funding options for regional level activity (eg general water rate)
- specify operation rules and procedures for Zone Water Management Committees
 - o rules of engagement
 - o setting honoraria
 - o appointing chair of Zone Water Management Committee.

2. Water Governance structure

The greatest challenge for the Strategy is to formulate a committee structure that is representative and operable, and that is trusted and accepted by the wider community as being in everyone's best interest.

The proposed structure wherever possible will formalise and build on existing community stakeholder-based groups. It will not dismantle or takeover from existing voluntary groups that work well.

Rather than adding another level of bureaucracy, this structure and the process of developing a Zone Implementation Programme will:

- replace and improve upon the current approach to building community consensus
- improve the current adversarial statutory planning processes by identifying and resolving conflict earlier in the process and at a level closer to the "grass roots".

Key requirements of the governance structure:

- functions must have legal status
- must achieve outcomes more effectively and efficiently than the current approach

- must increase the level of effective community engagement in the water management system
- must be cost effective to operate compared to alternatives.

Zone Water Management Committees

Composition

The balance and spread of interests of abstractive and non-abstractive users on the committee will be a contentious issue, given the varying levels of trust evident currently. Facilitation, leadership and communication will be the tools used to ensure the balance of interests is fair and workable. Furthermore, the use of targets, monitoring and transparent reporting will over time improve trust across the community and alleviate concerns.

Evidence and experience suggests the key to success is more about the level of resources and support provided to the processes and the Committee than its composition.

Some members could be specified:

- Environment Canterbury representative(s) for the Zone ex officio
- Mayor(s) or elected Councillor of TLA(s) covered by the Zone ex officio
- Ngāi Tahu Papatipu Runanga associated with the Zone ex officio.

Other members would represent the full range of water interests in the zone:

- major abstractive users eg energy generators, irrigation schemes
- environment, biodiversity, recreation, regional development, irrigated farming, dryland farming, and from the general community concerned.

A key condition is that all stakeholder appointees must live in or have a very close affinity with the Zone.

The principle of requiring people to live in or have a very close affinity with the zone is based on findings from social research literature. Working together over time in a relatively small community tends to foster broader perspectives, integrity and honesty. Connection to the "place" is a key catalyst for self-governance. Those who live within the target community are more likely to "own" the process and work out a win-win approach, possibly with very innovative ways, that everyone can agree to. The relatively close proximity of neighbours facilitates both monitoring and enforcement.

It recognised that the committees will need access to expertise which may not be available from people within the zone itself. This expertise will be provided by the Water Executive and paid professionals. It will also be possible to co-opt outside experts onto the committees in an ex officio roles.

Process of initial formation

The composition, and more importantly, the process of formation of the Zone Water Management Committee s is the key part of achieving this.

Two different ways of forming the Zone Water Management Committees were considered:

- from community facilitation
- from an appointment process by the Canterbury regional and district councils, and/or the Minister.

Process of regeneration

- Council representatives may change due to local body elections
- Once Zone Implementation Programmes are developed members may change on rotational basis.

Appointment of Chairperson

By Zone Water Management Committee from local community.

Payments to Committee members

Membership of the Committee will be a critically important factor in the success of the strategy, in particular ensuring that the process is collaborative and robust.

The options are:

- entirely voluntary
- · provide an honorarium
- provide a meeting allowance
- fully paid at an agreed amount.

It is difficult to see the scale of work required being done completely voluntarily. Some sort of honorarium would seem to be a minimum requirement.

Zone Water Management Committee servicing

It will be critically important that the Zone Water Management Committees are adequately serviced and supported, especially in the early stages of development.

This could include:

- facilitation by Water Executive staff
- servicing (organisation, recording etc) by territorial local authority staff.

Technical information - provided by planning and science staff from Territorial local authorities and Environment Canterbury.

On-going functions (post Zone Implementation Programme)

Following provision of the initial Zone Implementation Programme, the function of the Zone Water Management Committee will adjust to an overview role. Specific activities will include:

- review and update the Zone Implementation Programme on 3 year cycle
- monitoring income from targeted rate and expenditure, recommend rate adjustments if necessary
- monitoring of outcomes of the Zone Implementation Programme against the Targets
- input into Resource Management Act and Local Government Act planning processes applicable to the zone
- on-going role in communication with community and "soft policing" the audited self-management approaches.

Regional Water Management Committee

Composition

In practice, this Committee would be similar in nature and composition to the current Steering Group.

The Regional Water Management Committee will consist of:

- Chair appointed by the Canterbury regional and district councils
- Chairs of each Zone Water Committees
- Environment Canterbury nominee
- Te Runanga o Ngāi Tahu nominee
- Central Government nominee (ex officio)
- energy sector representative
- stakeholder representatives covering environment, recreation, biodiversity, primary industry, regional development.

The Regional Water Management Committee will be serviced by the Water Executive.

Functions

- Produce the Region Implementation Programme
- Co-ordinate updating of the Region Implementation Programme on a 3 yearly cycle
- Monitor and review Targets
- Monitor revenue and make recommendations.

Nesting of Governance to Match Water Management Issues

Tables 1 and 2 below set out what a possible framework could look like for the institutional arrangements for managing water quantity and water quality including the role of water user groups, and irrigation and property management plans.

TABLE 1: Water allocation

Rules Requirements	Boundaries	Choice arrangements	Monitoring	Sanctions	Conflict resolution
Extraction	Property	Consent	Compliance metering	RMA enforcement	Court
		Property management plan	ASM ³⁰ metering	Restorative justice	Negotiated agreement
	Irrigation scheme	Irrigation management plan	ASM metering	Contract penalty	Contract arbitration
Management of takes from rivers while on partial restriction	Consents connected to environmental flow monitoring point	Water user group	Aggregate of metered takes Environmental flow monitoring	Take restrictions	Negotiated take reductions
Allocation from: • Alpine rivers (no restriction) • foothill streams • lowland streams • groundwater zones	Zones based on source and use of water	Zone implementation programmes, RMA plans	Catchment water balance	Seasonal adjustments	Sharing agreements
Allocation from interzone storages or alpine rivers that supply more than one zone	Canterbury region	Regional implementation programmes RMA plans	Sustainability contribution (resource productivity, environmental flows)	Availability of water	Sharing agreements during scarcity
Allocation between energy and irrigation	National	National strategies, national RMA instruments	Contribution to national economy	Availability of water	Sharing agreements during scarcity

-

³⁰ Audited self management

TABLE 2: Water quality

Rules Requirements	Boundaries	Choice arrangements	Monitoring	Sanctions	Conflict resolution
Discharge to land and water	Property	Consent	Compliance monitoring of effects	RMA enforcement	Court
		Property management plan	ASM on land use practices	Restorative justice	Negotiated agreement
	Irrigation scheme	Irrigation management plan	ASM on scheme management	Contract penalty	Contract arbitration
Local contribution to contamination	Tributary catchment, stream reach	Living Streams Action Plan	Upstream/ Downstream monitoring of aggregate effects	Social pressure with RMA enforcement as back-up	Community negotiation with court as back-up
Catchment water quality	Zones based on source and use of water	Zone implementation Programmes RMA plans	Catchment contaminant balance, SOE monitoring	Land use and water use adjustments	Sharing agreements
Inter-zone transfers	Canterbury region	Regional implementation programmes RMA plans	Regional water quality monitoring	Availability of water	Inter-zone agreements
National water quality standards	National	National strategies adopted by zone and regional implementation plans National RMA instruments	Regional water quality monitoring	Land use and water use adjustments	Catchment and inter- zone agreements

Biodiversity protection and restoration

Overall approach

Stakeholder and public consultation on this strategy indicates that the declining health of aquatic ecosystems is of high concern to many people in Canterbury. In addition, healthy ecosystems are key to many other issues raised in submissions relating to cultural and recreational uses of waterways, and in turn cultural, economic and social well-being. In response, the importance of healthy ecosystems is reflected in the fundamental principles and the targets that drive this strategy.

Protection and restoration of biodiversity/ecosystems requires a dual approach of action on-the-ground (for example, planting and covenants) and improved planning frameworks. A systems approach is needed because freshwater habitats and ecosystems are generally part of larger, connected systems, and biodiversity depends on wider decision on environmental flows and water quality standards.

Over time, restoration and protection of biodiversity will become a pre-requisite of any new or reconfigured development. However, it is likely to be a few years before there is significant action through this channel, and there is therefore also a need for an "immediate steps" protection and restoration programme over the first 5 years of this strategy.

"Immediate Steps" protection and restoration programme

A programme to protect and restore freshwater biodiversity and water–use affected terrestrial biodiversity in Canterbury will involve:

- specific programmes for endangered and at-risk species including braided river birds, Canterbury mudfish, eels and native fish
- priority sites reflecting the Biodiversity Strategy for Canterbury approach
- holistic protection across each of:
 - o braided rivers
 - o Banks Peninsula and Kaikoura streams
 - o wetlands
 - aroundwater
 - high country lakes
 - o intermontane streams
 - o hill country catchments
 - o hapua, lagoons and estuaries
 - o artificial and modified water bodies
 - lowland streams.

The table in the Appendix to this Annex lists a set of restoration actions and planning matters that could be advanced immediately as part of an integrated, holistic approach. This recognises the importance of combining actions with a planning framework that sets limits for water flows and water quality consistent with the promotion of biodiversity protection.

Restoration and repair as part of sustainable development

In addition to the more immediate actions outlined in the Appendix, the following could be included as part of advancing the strategy's infrastructure development:

- identify opportunities for biodiversity/ecosystem health gains (and possible losses) from flow augmentation
- build "environmental share" components into infrastructural design to enhance flows in rivers, spring-fed streams, and/or lowland drainage systems, directly or via managed groundwater recharge
- build flow share and coastal erosion components into infrastructure that allows in coastal lagoon, estuaries and hapua for:
 - o natural opening regimes
 - natural mouth dynamics
 - o maintenance of water levels that are optimal for biodiversity values
 - coastal retreat of lagoons, estuaries and hapua and any surrounding stopbanks
- provide for flows from storage or other water delivery enhancements that would contribute to enhanced biodiversity/ecosystem health outcomes in water races
- identify areas for restoration and re-creation of wetlands
- identify sites where wetlands could be used for nutrient stripping
- investigate the potential for wetlands as "natural" storage mechanisms.

Cost of the Immediate Steps Programme

Three options have been developed based on a suite of indicative projects that have been priced, and these are set out in the Table 1 below. The costs are the total costs for on-the-ground works and would be spread over a 5 year period.

Table 1: Total expenditure over 5 years¹

	\$2 million	\$ 5 million	\$10 million	\$20 million
Upper basin ecosystem protection and pest control	2 alpine catchments	2 alpine catchments	3 alpine catchments	3 alpine catchments, 5 foothills catchments
Protection of a substantial wetland	2 wetlands	2 wetlands	10 wetlands	20 wetlands
Protection and restoration of a coastal lake or lagoon	Willow removal for 1 lake	Willow removal and riparian planting for 1 lake	Willow removal and riparian planting for 2 lakes	Willow removal and riparian planting for 3 lakes
Streamside and wetland fencing and planting ²		90 to 200 km of stream fencing and planting	230 to 500 km of stream fencing and planting	550 to 600 km of stream fencing and planting

¹ Excludes cost of administration, technical advice and monitoring

.

² As a reference point Lake Forsyth/Wairewa contains 180 km of streams in its catchment

Options for funding the Immediate Steps Programme

The funding option for the Immediate Steps programme would be:

- · district rates
- regional rates
- targeted regional rate supported by the Canterbury regional and district councils
- central government support
- land-owners/local community pay for some of the works.

A range of options is summarised in Table 2 below.

Table 2: Funding options

Size of fund over five years ³	Annual cost - includes costs to establish, advise and administer	Local government rates assuming 1/3 contribution from land owners and community	Local government rates assuming 1/3 contribution from land owners and community and 1/3 from central government
\$2 million	\$0.48 million	\$0.288 million	\$0.144 million
\$5 million	\$1.20 million	\$0.72 million	\$0.36 million
\$10 million	\$2.40 million	\$1.44 million	\$0.72 million
\$20 million	\$4.80 million	\$2.88 million	\$1.44 million

³ Each \$1 million dollars equates to 80c per \$100,000 capital value if across all Canterbury

Appendix to Annex I

Summary of "Immediate Steps" restoration actions and planning initiatives

Table 3 below lists a set of restoration actions and planning initiatives that could be advanced immediately as part of an integrated, holistic approach. The table recognises the importance of combining actions with a planning framework that sets limits for water flows and water quality consistent with the promotion of biodiversity protection.

Table 3: Potential priority restoration programme

Water Resources	Biodiversity Outcomes	Management as part of Priority 1 actions
Braided rivers	Maintain and restore the natural character of braided rivers as iconic natural landscapes/ features and for their associated habitats and species	Actions Control weeds and pests to enhance habitat values for threatened river bed birds Manage vehicle use and disturbance in river beds, and other wildlife Exclude stock
		 Planning Commence process for setting environmental flows that maintain flow variability (particularly in relation to the magnitude, timing and frequency of fresh and flood flows) and river bed processes Avoid structures that impede fish passage or alter channel forming processes
Banks Peninsula and Kaikoura streams: Streams and rivers on the peninsula and at Kaikoura have the best native fish diversity in the Eastern South Island, and contain endemic invertebrate species. High habitat values of peninsula streams may reflect the extent of riparian vegetation along many waterways	Maintain or enhance habitat values for native fish and aquatic invertebrates. Improve water quality	Actions Revegetation of margins, particularly in lower catchments. Remove barriers to fish passage e.g. road culverts, weirs, and dams. Restoration/ translocation Banks Peninsula is a priority site Planning Set environmental flows that maintain flow variability, and avoid takes that individually or cumulatively abstract a large proportion of stream flow

Wetlands: Includes swamps, bogs and seeps	Maintain natural character, hydrology, connectivity (where relevant), trophic status, ecological functioning and habitat diversity	Actions
High country lakes	Maintain natural character, levels, connectivity, trophic status and habitat diversity	Actions Stock exclusion Pest and weed (e.g. willow) control to enhance habitat values In some instances retain disconnectivity (e.g. tarns) Protect outlet streams Planning Avoid level controls (e.g., weirs) and other barriers to connectivity Catchment management including allocation limits for nutrient inputs within particular lake catchments
Intermontane streams: Catchments and margins often have higher natural character and are less modified that is the case for lowland streams	Maintain natural character, flow variability, water quality, habitat values	Actions
Hill country catchments	Maintain stream flows, water quality and habitat values	Planning Commence process for setting environmental flows Set water quality standards and/or catchment contaminant load limits

Groundwater: Braided rivers are intimately connected with groundwater resources – part of the same body of water. Springs are "hotspots" for biodiversity	Maintain water quality, quantity, velocities and levels. Retain ecological integrity of unconnected aquifers	Actions • Maintain or restore environmental flows and levels in contributing water bodies • Control abstractions to retain hydrological head – important for springs and spring fed streams and groundwater velocities (important for groundwater quality) • Avoid establishing
		hydrological connections between isolated aquifers Planning Groundwater management zones to protect water quality and quantity
Hapua, lagoons, estuaries	Maintain natural character, connectivity, trophic status and habitat diversity	Actions Stock exclusion (fencing) Pest and weed (e.g. willow) control to enhance habitat values Riparian planting of tributaries Planning Set water quality standards and catchment contaminant load limits. Avoid barriers to connectivity Allow for coastal retreat on eroding coastlines Integrate across district/regional council boundaries
Artificial and modified waterbodies: Water races can be a last repository of biodiversity, particularly on the Plains, and also provide connectivity Lowland streams Many lowland springs and streams have been highly modified and are considered to be drains. However, these modified waterways often have high potential or actual biodiversity value	Retain key sites for biodiversity Clearly identify as natural water, and protect and restore key habitats for biodiversity	Actions Investigate biodiversity gains and losses where water races are to be shut down or replaced with piped water supplies Where retained, investigate whether reduced flows could maintain values Planning Identify important sites Protect and enhance waterbodies with high biodiversity functions Investigate requirements for flow and habitat maintenance

Annex J

Infrastructure options

Water availability has been a central issue throughout the development of the Canterbury Water Management Strategy (CWMS). The first stage concluded that:

- without the development of water storage, the irrigated areas in Canterbury can be expected to reach a plateau well short of the full potential for irrigated areas
- there are few suitable storage sites and district councils need to work alongside Environment Canterbury to identify possible sites and ensure these sites are not foreclosed for future development by ad-hoc planning
- the region needs a strategic plan that integrates both long-term development and environmental protection
- the future development of Canterbury's water resources will require strategic integrated water resource management.

This led to the second stage of the strategy to explore major storage sites. The key output of CSWS Stage 2 was a suite of water supply options for each part of Canterbury. Each system option comprised the physical components such as water sources, storage and water conveyance facilities and management components such as river allocation rules. Hydrological performance was evaluated by computer, simulating the day-to-day operation of each system option over long periods using historical data to test practicality and determine effects on river flow regimes.

The work of CSWS Stage 2 was been extended by multi-stakeholder evaluation undertaken for CSWS Stage 3. This identified additional options and variations on the options analysed for CSWS Stage 2.

The multi-stakeholder groups in Stage 3 evaluated water storage options based on 12 major reservoirs from Hurunui to Pareora Rivers. Environmental, social, economic and cultural impacts of each site were assessed at stakeholder meetings. The group's evaluations indicated that some options, including Lake Sumner, Lake Coleridge, Lake Opuha, and reservoirs in a mid Hurunui River tributary, Lees Valley, Stour River and Pareora River, were more likely to meet a range of expectations and requirements than other options considered. Other options were rejected because of strong concerns raised by the stakeholders, or because another option (or combination) provided a better opportunity to meet environmental and economic expectations. For the sub-region from Ashley River to Rangitata River, the group considered that an integrated system, combining several individual options, was desirable and should be investigated further.

CSWS Stage 3 only considered options based on major reservoirs (more than 50,000,000m3). Limited consideration was given to on-farm storage. The option of "no more major storage" was also evaluated. Other potential options include off-river storage, tributary storage, galleries for high flows, groundwater storage and storage within irrigation schemes. Stage 3 also recognised that there were other important considerations to be dealt with as well as storage such as environmental and recreational impacts of these infrastructure projects and the consequential effects of further land use intensification.

Some further investigations have been undertaken for Stage 4 and the sustainability appraisal work has identified the need for additional work to test the sustainability of options that are considered to have the greatest potential.

A summary is set out below of storage opportunities for mid/central Canterbury, north Canterbury and south Canterbury.

Mid-central Canterbury options

The CSWS Stage 2 evaluated the following tributary storages with diversions from major rivers to provide sufficient volume for irrigation:

- storage on the Stour River with diversions from the South Branch of the Ashburton River (up to 10cumecs)
- storage on the Stour River with diversions from the Rakaia River (up to 17cumecs)
- storage in Lees Valley in the Ashley River catchment with diversions from the Esk River (a tributary of the Waimakariri River)
- storage in the Wainiwaniwa valley with diversions from the Waimakariri River (up to 40 cumecs).

A storage in Lees Valley was seen to be more likely to be sustainable than other storage options. The use of Lake Coleridge as a storage was also considered.

The CSWS Stage 3 evaluation also indicated a desire for an integrated and reasonably equitable solution to Canterbury's future water that addresses water demand in mid-central Canterbury regions including south of Rangitata River, minimises the major storages required, puts water back into lowland streams, protects flow variability and low-flows in major alpine rivers, and fully and properly accounts for environmental and social impacts.

Further investigations in Stage 4 analysed what could be achieved in mid Canterbury by incorporating efficiency gains from piped distribution and improved irrigation efficiencies, and from re-allocation so that irrigation from surface water supply was used in the upper part of the catchment and groundwater was used in the lower part of the catchment.

These investigations showed that instead of requiring two storages (Lake Coleridge and Stour Valley) of 312Mm3 to irrigate all of the 146,300ha of potentially irrigable areas in mid Canterbury, Lake Coleridge alone in conjunction with efficiency gains and re-allocation could achieve the same result with half the storage (158Mm3). In addition the volume taken from the Ashburton River could be substantially reduced thereby improving environmental flows and river habitat.

At the time of writing of this report, commissioners have indicated that they would decline the Central Plains Water proposal for a storage in the Wainiwaniwa Valley. Consideration is now being given to other options that do not involve surface water storage, including run-of-river schemes and managed aquifer recharge.

More detailed investigations are needed to:

- assess the feasibility and sustainability of a Lees Valley storage
- check the sustainability of the use of Lake Coleridge for storage, particularly in relation to the water clarity effects from additional inflow from the Wilberforce and the lake fishery viability; and the integration of power generation and irrigation supply
- test the feasibility of efficiency improvements and re-allocation in Mid Canterbury, and of the technical feasibility and governance arrangements for groundwater storage in the Central Plains.

North Canterbury options

The North Canterbury evaluation in CSWS Stage 2 looked at use of lakes as the cheapest means of storage, storage on the main tributaries, and storage on smaller tributaries with diversions from main stems as well as storages on smaller catchments.

The short listed storage sites from a hydrological perspective were:

- storage on the South branch of the Hurunui River (96Mm3)
- control structure on Lake Sumner managed within its normal natural operating range (37 Mm3)
- combinations of storage on the South Branch and controls on Lake Sumner
- storage on the Waitohi (130Mm3) with pumping from the Hurunui or Seaward Rivers
- storage on the Mandamus (35Mm3): two possible sites
- storage on the Pahau (20Mm3)
- storage on the Waipara North Branch (30Mm3).

CSWS Stage 3 considered a wider variety of Lake Sumner and Hurunui South Branch combinations. It also considered the effects on the salmon fishery, braided river bird habitat, kayaking and jet boating with mixed views about the sustainability of the outcomes.

The Hurunui water project is proposing a combination of a control structure on Lake Sumner and storage on the Hurunui South Branch and has recently submitted a consent application for the project.

A Board of Inquiry has recently reported to the Minister for the Environment recommending that there be a Water Conservation Order on the Hurunui including Lake Sumner. At the time of writing, the decision has been appealed to the Environment Court.

Investigations as part of Stage 4 are underway to look at less controversial options which could involve tributary storage, contributions from a Lees Valley storage, increased efficiency of existing irrigated areas, integration with groundwater and possible contributions from the Waiau River.

South Canterbury Options

The South Canterbury evaluation confirmed how 'water short' the area is unless it can access water from alpine rivers (Waitaki and Rangitata Rivers). The current Opuha scheme is unlikely to meet demand from its existing irrigators in all years. In very dry years, like 1988, the lake may not refill in autumn/winter leading to irrigation restrictions of three months or more.

The main options that were considered were as follows:

- raise Opuha dam by 6m to 56m (active storage raised from 83Mm3 to 133Mm3): this would improve the substandard reliability for existing consent holders but only small additional area of irrigation (2,810ha)
- raise Opuha dam and add 45m dam on Opihi River (active storage 157Mm3): flow variability affected and full command area (41,00ha) cannot be reliably irrigated
- Opuha dam with Lake Tekapo inflow (10 cumecs peak diversion; 94 Mm3 average seasonal volume)
- Pareora dam (35m): Storage (54Mm3) able to reliably irrigate 6,250ha
- off-channel storage (Stoneleigh Road): up to 80Mm3 possible.

There is also the Hunter Downs scheme which is currently in the consenting process and the Rangitata South proposal for off-river storage of high flows from the Rangitata River, the consent for which has been recently granted by commissioners.

From a strategic perspective the most likely options for storage for further irrigation development in South Canterbury are either:

- the addition of water from Lake Tekapo to improve the reliability of Opuha dam: or
- the extension of Hunter Downs to the north to supply parts of South Canterbury.

Further investigation is needed on the effect of using water from Lake Tekapo for irrigation on energy security, and the viability of extending the Hunter Downs scheme.

Summary

The options that have the greatest potential to meet a range of expectations are summarised in Table 1. The table indicates issues that were highlighted during Stage 3 and have been investigated; a set of strategic issues that need to be addressed to test the strategic viability of the infrastructure; and examples of biodiversity and recreation issues that have been raised for each option. The issues in Table 1 will, with other issues, form part of testing and redesigning the options against the fundamental principles and targets of this strategy through regional and zone implementation programmes, and the regional storage plan. Detailed environmental, economic, social and cultural assessment will be needed. Ultimately any options that proceed will be required to obtain resource consents under the Resource Management Act.

The Stage 3 work highlighted three major issues common to all options – the impacts of land use intensification on water quality; mitigation and management systems for water quality; and methods for maintaining and improving flow variability and low flows in major rivers. There is a strong emphasis on these issues within the strategy through fundamental principles and actions on environmental protection and restoration, and further detail will be need for each option.

Table 1: Potential strategic options

POTENTIAL OPTION	ISSUES INVESTIGATED	STRATEGIC INFRASTRUCTURE ISSUES TO BE ADDRESSED	EXAMPLES OF ENVIRONMENTAL AND RECREATIONAL ISSUES
Lees Valley storage	Few land holders Minor loss of productive or high conservation land Long lag time to fill reservoir	Assess the feasibility and sustainability of high and low dam options, and water delivery	 Fishery effects from inter- catchment water transfer Effects on Esk River, Ashley gorge, river mouth ecology and opportunities to enhance flows and emulate natural fluctuations
Use of Lake Coleridge for storage	Can be managed in current operating range	 Integration of power generation with existing user Sedimentation effects on water clarity Compatibility with WCO 	 Fishery and other sustainability effects of varying lake levels and water clarity Effects on lakeside vegetation, baches and recreation
Efficiency improvements and re-allocation in Mid Canterbury	 Reduces storage required by half Reduces pressure on Ashburton River Piped distribution needed Reconfiguration of consents 	 Viability of reconfiguring consents Transitional arrangements for implementation Avoiding suboptimal outcomes with current proposals Effects on storage requirements, and consequential infrastructure 	Ability to use to restore flows in some waterbodies
Groundwater storage in the Central Plains.	Preliminary investigation into feasibility underway	Test the feasibility and governance arrangements	 Ecology of groundwater systems given role of stygofauna in protecting groundwater purity Restoration of aquifer levels and lowland stream flows

POTENTIAL OPTION	ISSUES INVESTIGATED	STRATEGIC INFRASTRUCTURE ISSUES TO BE ADDRESSED	EXAMPLES OF ENVIRONMENTAL AND RECREATIONAL ISSUES
Integrated option for Hurunui.	Under investigation	Understand potential for Tributary storage; Contributions from a Lees Valley storage Increased efficiency of existing irrigated areas Integration with groundwater Possible contributions from the Waiau Compatibility with water conservation order	Effects of storage on wild river and conservation values Maintenance of natural flow variations
Water from Lake Tekapo to South Canterbury	Under consideration	Implications for energy security Comparative value of irrigation, energy and biodiversity Need for water within Waitaki catchment Feasibility and sustainability of proposal	 Fishery effects from inter- catchment water transfer Flood peak,braided character and habitat restoration opportunities in Opuha Terrestrial biodiversity on diversion route
Extension of Hunter Downs to the north	Consent application for Hunter Downs is currently being considered by Commissioners	Feasibility and sustainability of extension.	Opportunities for reduced pressure on foothill rivers Impacts of landuse intensification on foothill rivers and groundwater Restoration of lowland streams and coastal lagoons e.g. Wainono

Annex K

Regulatory backing to the Strategy

Overview

Regulatory backing will be required to implement the Canterbury Water Management Strategy.

Resource Management Act instruments govern the management of water resources and set the environmental limits (environmental flows and levels and water quality standards), efficiency requirements, guide resource consent decisions, and provide for the review and transfer of existing water permits.

Local Government Act instruments set the funding and priority of regulation, incentives, investigations and other actions which in combination support the strategy.

A priority for the implementation of the Canterbury Water Management Strategy is the setting of environmental limits within the first two years. Resource Management Act instruments will be required to do this.

This Annex sets out Environment Canterbury's programme of Resource Management Act instruments that will give effect to the strategy. Table 1 summarises the actions over the next 18 months.

Regional Policy Statement

Regional policy statements are prepared by regional councils to address significant resource management issues in their region. Regional policy statements are compulsory and their provisions must be reviewed every 10 years. All regional plans and district plans must give effect to the regional policy statement. Resource consents must have regard to the regional policy statement.

The Canterbury Regional Policy Statement (RPS) was made operative in 1998 and is currently under review. It contains chapters on a variety of topics. Of particular relevance to this strategy are the chapters relating to:

- water, beds or lakes and rivers and their margins
- soils and land use
- landscape, ecology and heritage
- provision for the relationship of tangata whenua with resources.

One of the key roles of the revised water chapter will be to incorporate the fundamental principles and other parts of this strategy that are best implemented through the Resource Management Act.

The consultation draft of a revised water chapter will be released by the end of 2009, with the aim of releasing the proposed RPS (all chapters) for formal submissions under Resource Management Act hearing processes in the 3rd quarter of 2010.

Once submissions have been considered by council (or commissioners appointed by council) the RPS will be made operative, subject to appeal to the Environment

Court. If it is appealed only those parts not subject to appeal can become operative.

Regional Plans

Canterbury Natural Resources Regional Plan (NRRP)

This is a region-wide plan prepared by Environment Canterbury that sets up a consistent framework for water management in Canterbury. It establishes a framework to guide resource consent decisions and the development of more detailed local or catchment plans.

The proposed NRRP contains guiding objectives and policies for:

- environmental flows and levels and water quality limits for surface and groundwater
- efficiency requirements
- measures for wetlands and beds of lakes and rivers
- identification of areas to be protected in their current state (generally waterbodies which are in, or close to, their natural state).

The NRRP contains environmental flows for the Ashburton, Ashley, Avon and Heathcote rivers, and allocation limits (the equivalent of environmental flows) for groundwater zones. For other water bodies, it contains a set of provisions that apply in the absence of a local or catchment plan.

It also sets out detailed water quality limits for groundwater and surface water throughout the region.

Current status of NRRP

Commissioners appointed by Council have heard submission on the proposed Natural Resources Regional Plan and will release decisions in 2010. The exact timing is subject to change but is expected to be during the 3rd quarter of 2010.

Variations to proposed NRRP that set environmental flows for the following rivers have all been notified: Kaikoura (some rivers), Conway, Motunau, Hurunui, Waihao and for some streams/rivers in part of the Ellesmere/Te Waihora catchment.

While they have separate submission and hearing processes, some of these variations will proceed as part of the wider proposed NRRP process with decisions released once decisions on the proposed NRRP are available; while others are likely to be replaced by a "stand-alone" flow plan for the catchment³¹.

These "stand-alone" plans are being developed with a community advisory group with membership open to any interested party as it was for the variations to the NRRP. For some rivers where an NRRP variation was notified, council has yet to

³¹ In March 2009, Environment Canterbury decided to complete some of these environmental flow processes through "stand alone" plans. The drivers for this decision were to provide a specific plan that would clearly deal with local issues, and to hasten the environmental flows and the NRRP process by not adding further variations to the NRRP. They also provide an opportunity to set groundwater and surface water environmental limits in a more integrated way than the proposed NRRP, which will help give effect to the integrated management principle of this strategy.

decide whether it is quicker to pursue the variation or to issue a separate environmental flow plan. These decisions will be made in 2009.

There are currently three plans that are equivalent to a "stand-alone" catchment plan – Opihi River Regional Plan (2000), Waimakariri River Regional Plan (2004), and Waitaki Catchment Water Allocation Regional Plan (2006).

Table 1 at the end of this section (see over) lists all catchments involved in a variation or plan change over the next 12 months and details the timing of decisions and actions.

Role of zone and regional water management committees

Understanding the current planning framework and processes will be a key requirement for zone and regional water management committees. Development of plans including decisions on scope, the need for and timing of plan changes, and, most importantly, plan implementation can all be undertaken with local input through the zone and regional committees.

Timetable

Table 1: Overall regulatory timetable for 2009 and 2010

Timetable for 2009 and 2010		
4 th quarter 2009 (Oct to Dec)	 Preparation and release of consultative draft water chapter Regional Policy Statement Decisions on how to progress Conway, Hurunui³², Waimakariri, Lake Ellesmere/Waihora tributaries, Waihao/Wainono lagoon tributaries Further submissions called for on plan change to Waimakariri River regional plan Hearings on Kaikoura variation 	
1 st quarter 2010 (Jan to Mar)	 Formal notification and call for submissions on Waipara and Waiau proposed Environmental Flow plans Waimakariri Plan change progresses to hearing 	
2 nd quarter 2010 (Apr to June)	Formal notification and call for submissions on Pareora proposed Environmental Flow plan	
3 rd quarter 2010 (July to Sept)	 Formal notification and call for submissions on Regional Policy Statement Decision on proposed NRRP expected including groundwater zones, Ashburton, Avon/heathcote, Ashley and Motunau environmental flows Formal notification and call for submissions on Orari proposed Environmental Flow plan Work starts with community advisory groups for Banks Peninsula, Hinds and remaining Kaikoura streams Work starts on plan changes for Opihi and Waitaki³³ plans Work starts on Waimkariri tribuaties (lower plains) 	
4 th quarter 2010 (Oct to Dec)		

Timing may be influenced by Water Conservation Order proceedings
 Plan change to address changes to allocation table highlighted as necessary during consent process for lower Waitaki river.

Annex L

Role, structure and funding of the Water Executive

Role of the water executive

The initial role of the Water Executive will be:

- enabling the zonal and regional committees and supporting the preparation of implementation programmes, including drawing up a practice guide for the committees.
- establishment of immediate steps ecosystem restoration programme and the role of zonal and regional committees (note once established work will be delivered by other parts of Environment Canterbury consistent with the Canterbury Biodiversity Strategy)
- facilitation of a working group that will oversee the development of water entity concept
- facilitation of a process to establish legislative change required to implement the strategy
- liaison with central government, Ngāi Tahu on the establishment of the national tripartite forum.

Within the first 12 months the role will extend to include:

- providing facilitation, policy and technical advice to the zonal and regional committee - this will need to be strongly supported by other Environment Canterbury staff
- coordination of recommendations from and to the mayoral forum and tripartite forum
- linking the regional and zonal implementation programmes with Environment Canterbury work programmes (investigations, monitoring, planning resource consents, biodiversity, and community/sector projects)
- · development of funding mechanisms
- development of the regional storage plan
- involvement in establishment of water entity or entities
- ongoing liaison with Ngāi Tahu, local authorities, land and water users, and other stakeholder organisations.

Overtime the role will extend to:

- developing incentive and brokering programmes for water use efficiency and land management in combination with industry sectors
- liaison with the water entity or entities to ensure infrastructure proposals aligned with the fundamental principles, targets and zonal/regional implementation programmes
- monitoring and reporting on the strategy.

Structure of the water executive

The Water Executive will be a new unit within Environment Canterbury but separate from the current seven Environment Canterbury directorates. The proposed structure is an Executive Director, with five senior staff and up to five support staff.

The Executive Director will be responsible to the Regional Water Management Committee and report to the Chief Executive of Environment Canterbury. The Executive's key role will be to drive the implementation of the strategy, championing the strategy in Canterbury community, and liaison with the Mayoral Forum and central government.

The five senior staff will have expertise in:

- facilitation
- commercial arrangements
- sustainability approaches to water management
- policy and implementation across social, cultural, economic and ecological outcomes
- technical linking between social, cultural, economic and ecological knowledge
- relationship management and iwi liaison.

Support staff are likely to include administrative support, project management and up to 3 community facilitators who are located throughout the region.

Funding of the water executive

The Executive Director and the senior roles in the Water Executive roles are additional to Environment Canterbury's existing activities and will require a new funding stream. As for the Immediate Steps restoration programme, public funding will be required to establish the executive and for the first few years of its operation. Funding will need approval through a consultative process under the Local Government Act. Over time it is intended to be funded through a development levy.